

SOUTHERN CALIFORNIA ASSOCIATION OF GOVERNMENTS 900 Wilshire Blvd., Ste. 1700 Los Angeles, CA 90017 T: (213) 236-1800 www.scag.ca.gov

REGIONAL COUNCIL OFFICERS

President **Art Brown, Buena Park**

First Vice President Curt Hagman, County of San Bernardino

Second Vice President Cindy Allen, Long Beach

Immediate Past President Jan C. Harnik, Riverside County Transportation Commission

COMMITTEE CHAIRS

Executive/Administration Art Brown, Buena Park

Community, Economic & Human Development Frank Yokoyama, Cerritos

Energy & Environment **Deborah Robertson, Rialto**

Transportation
Tim Sandoval, Pomona

MEETING OF THE

ENERGY AND ENVIRONMENT COMMITTEE

Members of the Public are Welcome to Attend In-Person & Remotely

Thursday, July 6, 2023 9:30 a.m. – 11:30 a.m.

To Attend In-Person:

SCAG Main Office – Policy A Meeting Room 900 Wilshire Blvd., Ste. 1700 Los Angeles, CA 90017

To Watch or View Only:

https://scag.ca.gov/scag-tv-livestream

To Attend and Participate on Your Computer: https://scag.zoom.us/j/317727062

To Attend and Participate by Phone:

Call-in Number: 1-669-900-6833

Meeting ID: 317 727 062

PUBLIC ADVISORY

If members of the public wish to review the attachments or have any questions on any of the agenda items, please contact Maggie Aguilar at (213) 630-1420 or via email at aguilarm@scag.ca.gov. Agendas & Minutes are also available at: www.scag.ca.gov/committees.

SCAG, in accordance with the Americans with Disabilities Act (ADA), will accommodate persons who require a modification of accommodation in order to participate in this meeting. SCAG is also committed to helping people with limited proficiency in the English language access the agency's essential public information and services. You can request such assistance by calling (213) 630-1420. We request at least 72 hours (three days) notice to provide reasonable accommodations and will make every effort to arrange for assistance as soon as possible.



Instructions for Attending the Meeting

To Attend In-Peron and Provide Verbal Comments: Go to the SCAG Main Office located at 900 Wilshire Blvd., Ste. 1700, Los Angeles, CA 90017 or any of the remote locations noticed in the agenda. The meeting will take place in the Policy A Meeting Room on the 17th floor starting at 9:30 a.m.

To Attend by Computer: Click the following link: https://scag.zoom.us/j/317727062. If Zoom is not already installed on your computer, click "Download & Run Zoom" on the launch page and press "Run" when prompted by your browser. If Zoom has previously been installed on your computer, please allow a few moments for the application to launch automatically. Select "Join Audio via Computer." The virtual conference room will open. If you receive a message reading, "Please wait for the host to start this meeting," simply remain in the room until the meeting begins.

To Attend by Phone: Call **(669) 900-6833** to access the conference room. Given high call volumes recently experienced by Zoom, please continue dialing until you connect successfully. Enter the **Meeting ID: 317 727 062**, followed by **#**. Indicate that you are a participant by pressing **#** to continue. You will hear audio of the meeting in progress. Remain on the line if the meeting has not yet started.

Instructions for Participating and Public Comments

Members of the public can participate in the meeting via written or verbal comments.

1. In Writing: Written comments can be emailed to: ePublicComment@scag.ca.gov. Written comments received by 5pm on Wednesday, July 5, 2023, will be transmitted to members of the legislative body and posted on SCAG's website prior to the meeting. You are not required to submit public comments in writing or in advance of the meeting; this option is offered as a convenience should you desire not to provide comments in real time as described below. Written comments received after 5pm on Wednesday, July 5, 2023, will be announced and included as part of the official record of the meeting. Any writings or documents provided to a majority of this committee regarding any item on this agenda (other than writings legally exempt from public disclosure) are available at the Office of the Clerk, at 900 Wilshire Blvd., Suite 1700,



Los Angeles, CA 90017 or by phone at (213) 630-1420, or email to aguilarm@scag.ca.gov.

- 2. **Remotely:** If participating in real time via Zoom or phone, please wait for the presiding officer to call the item for which you wish to speak and use the "raise hand" function on your computer or *9 by phone and wait for SCAG staff to announce your name/phone number.
- 3. <u>In-Person</u>: If participating in-person, you are invited but not required, to fill out and present a Public Comment Card to the Clerk of the Board or other SCAG staff prior to speaking. It is helpful to indicate whether you wish to speak during the Public Comment Period (Matters Not on the Agenda) and/or on an item listed on the agenda.

General Information for Public Comments

Verbal comments can be presented in real time during the meeting. Members of the public are allowed a total of 3 minutes for verbal comments. The presiding officer retains discretion to adjust time limits as necessary to ensure efficient and orderly conduct of the meeting, including equally reducing the time of all comments.

For purpose of providing public comment for items listed on the Consent Calendar, please indicate that you wish to speak when the Consent Calendar is called. Items listed on the Consent Calendar will be acted on with one motion and there will be no separate discussion of these items unless a member of the legislative body so requests, in which event, the item will be considered separately.

In accordance with SCAG's Regional Council Policy, Article VI, Section H and California Government Code Section 54957.9, if a SCAG meeting is "willfully interrupted" and the "orderly conduct of the meeting" becomes unfeasible, the presiding officer or the Chair of the legislative body may order the removal of the individuals who are disrupting the meeting.



TELECONFERENCE AVAILABLE AT THESE ADDITIONAL LOCATIONS

Ana Beltran	Art Bishop	Daniel Brotman
America's Best Value Inn	City of Apple Valley - City Hall	City of Glendale - City Hall
Westmorland	14955 Dale Evans Parkway	613 E Broadway, Suite 200
351 W. Main Street	Conference Room A	Glendale, CA 91206
Westmorland, CA 92281	Apple Valley, CA 92307	
Ned E. Davis	Rick Denison	Shari L. Horne
City of Westlake Village - City Hall	Yucca Valley Town Hall	City of Laguna Woods - City Hall
31200 Oak Crest Drive, Westlake	57090 Twentynine Palms Hwy	24264 El Toro Road
Village, CA 91361	Yucca Valley, CA 92284	Laguna Woods, CA 92637
Britt Huff	Dan Kalmick	Joe Kalmick
City of Rolling Hills Estates - City Hall	City of Huntington Beach - City Hall	City of Seal Beach - City Hall
4045 Palos Verdes Drive North	2000 Main Street, 4th Floor	211 8th Street
Rolling Hills Estates, CA 90274	Conference Room 2	Council Chambers
	Huntington Beach, CA 92648	Seal Beach, CA 90740
Vianey Lopez	Cynthia Moran	Tamala Takahashi
Ventura County Government	Chino Hills Government Center	City of Burbank - City Hall
Center	14000 City Center Drive	275 East Olive Avenue
800 S. Victoria Avenue	Second Floor - City Council Office	Council Conference Room, 2nd
Ventura, CA 93009	Chino Hills, CA 91709	Floor
		Burbank, CA 91502
Connor Traut		
Traut Firm		
5 Hutton Centre Drive, Suite 700		
Santa Ana, CA 92707		
•		



EEC - Energy and Environment Committee Members – July 2023

1. Hon. Deborah Robertson EEC Chair, Rialto, RC District 8

2. Sup. Luis Plancarte **EEC Vice Chair, Imperial County**

3. Hon. Damon Alexander San Bernardino, SBCTA

4. Hon. Ana Beltran Westmorland, ICTC

5. Hon. Arthur Bishop Apple Valley, SBCTA

6. Hon. Phil Brock Santa Monica, WSCCOG

7. Hon. Daniel Brotman Glendale, AVCJPA

8. Hon. Margaret Clark Rosemead, RC District 32

9. Hon. Robert Copeland Signal Hill, GCCOG

10. Hon. Paul Courtney Barstow, SBCTA

11. Hon. Jenny Crosswhite Santa Paula, RC District 47

12. Hon. Maria Davila South Gate, GCCOG

13. Hon. Ned Davis Westlake Village, LVMCOG

14. Hon. Rick Denison Yucca Valley, SBCTA

15. Hon. Shari Horne Laguna Woods, OCCOG



16. Hon. Britt Huff Rolling Hills Estates, SBCCOG

17. Hon. Dan Kalmick Huntington Beach, OCCOG

18. Hon. Joe Kalmick Seal Beach, RC District 20

19. Hon. Elaine Litster Simi Valley, VCOG

20. Hon. Vianey Lopez **Ventura County**

21. Hon. Lauren Meister West Hollywood, RC District 41

22. Hon. Cynthia Moran Chino Hills, SBCTA

23. Hon. Oscar Ortiz Indio, RC District 66

24. Hon. Jeannette Sanchez-Palacios Ventura, VCOG

25. Hon. Jennifer Stark Claremont, SGVCOG

26. Hon. Tamala Takahashi Burbank, SFVCOG

27. Hon. Connor Traut Buena Park, OCCOG

28. Hon. Stephanie Virgen Coachella, CVAG

29. Hon. Dale Welty Canyon Lake, WRCOG

30. Hon. Edward Wilson Signal Hill, GCCOG



Southern California Association of Governments 900 Wilshire Boulevard, Suite 1700 - Policy A Meeting Room Los Angeles, CA 90017 Thursday, July 6, 2023 9:30 AM

The Energy and Environment Committee may consider and act upon any of the items on the agenda regardless of whether they are listed as Information or Action items.

CALL TO ORDER AND PLEDGE OF ALLEGIANCE

(The Honorable Deborah Robertson, Chair)

PUBLIC COMMENT PERIOD (Matters Not on the Agenda)

(Ryan Wolfe, Manager of Sustainable & Resilient Development)

(Ryan Wolfe, Manager of Sustainable & Resilient Development)

7. Climate Action Resolution Quarterly Update

This is the time for public comments on any matter of interest within SCAG's jurisdiction that is **not** listed on the agenda. For items listed on the agenda, public comments will be received when that item is considered. Although the committee may briefly respond to statements or questions, under state law, matters presented under this item cannot be discussed or acted upon at this time.

REVIEW AND PRIORITIZE AGENDA ITEMS

CONSENT CALENDAR

Approval Items

<u>/ \p</u>	provaritems		
1.	Minutes of the Meeting – June 1, 2023		PPG. 7
Re	ceive and File		
2.	Energy and Environment Committee Outlook and Future Agenda Items		PPG. 14
3.	REAP 2.0 Program Call for Applications Update		PPG. 16
4.	Connect SoCal 2024: Policy Framework		PPG. 23
5.	Connect SoCal 2024 Program Environmental Impact Report (State Clearingho 2022100337): Status Update on Additional Stakeholder Outreach and Preliminary Outlin Contents		PPG. 40
IN	FORMATION ITEMS		
6.	Connect SoCal 2024: Climate Resilience	45 Mins.	PPG. 47

PPG. 49

15 mins.



8. Connect SoCal 2024: Outreach Update (Leslie Cayton, Associate Regional Planner)

15 Mins. PPG. 69

9. Draft Connect SoCal 2024 Performance Measures (Mike Gainor, Senior Regional Planner)

10 Mins. PPG. 141

(White Guillot, Selliot Regional Flammer

CHAIR'S REPORT

(The Honorable Deborah Robertson, Chair)

STAFF REPORT

(Rachel Wagner, Government Affairs Officer, SCAG Staff)

ANNOUNCEMENTS

ADJOURNMENT



AGENDA ITEM 1

REPORT

Southern California Association of Governments

July 6, 2023

MINUTES OF THE MEETING ENERGY AND ENVIRONMENT COMMITTEE THURSDAY, JUNE 1, 2023

THE FOLLOWING MINUTES ARE A SUMMARY OF ACTIONS TAKEN BY THE ENERGY AND ENVIRONMENT COMMITTEE (EEC). A DIGITAL RECORDING OF THE ACTUAL MEETING IS AVAILABLE AT: http://scag.iqm2.com/Citizens/>.

The Energy and Environment Committee (EEC) of the Southern California Association of Governments (SCAG) held its regular meeting both in person and virtually (telephonically and electronically). A quorum was present.

Members Present

Imperial County
SBCTA
District 30
WSCCOG
SGVCOG
GCCOG
SBCTA
District 47
SBCTA
OCCOG
SBCCOG
OCCOG
District 20
VCOG
Ventura County
District 41
SBCTA
CVAG
SGVCOG
SFVCOG



Members Not Present

Hon. Ana Beltran, Westmoreland	ICTC
Hon. Daniel Brotman, Glendale	AVCJPA
Hon. Maria Davila, South Gate	GCCOG
Hon. Ned Davis, Westlake Village	LVMCOG
Hon. Deborah Robertson, Rialto (Chair)	District 8
Hon. Jeannette Sanchez-Palacios, Ventura	VCOG
Hon. Connor Traut, Buena Park	OCCOG
Hon. Dale Welty, Canyon Lake	WRCOG
Hon. Edward H.J. Wilson, Signal Hill	GCCOG

CALL TO ORDER AND PLEDGE OF ALLEGIANCE

Vice Chair Luis Plancarte called the meeting to order at 9:31 a.m. and Policy Committee member Oscar Ortiz, Indio, RC District 66 led the Pledge of Allegiance. Staff confirmed a quorum was present.

PUBLIC COMMENT PERIOD

Vice Chair Luis Plancarte opened the public comment period and provided detailed instructions on how to provide public comments. He noted that this was the time for members of the public to offer comment for matters that are within SCAG's jurisdiction but are not listed on the agenda.

He reminded the public to submit comments via email to EECPublicComment@scag.ca.gov. He noted that public comments received via email after 5pm on Wednesday, May 31, 2023, would be announced and included as part of the official record of the meeting.

SCAG staff noted no public comments had been received before the 5:00 p.m. deadline on May 31, 2023.

Patrick Zippel, with CLEAResult, addressed the committee and provided comments regarding an energy program called Public Energy Performance which was being implemented in Southern California Edison territory.

Seeing no additional public comment, Vice Chair Plancarte closed the public comment period for matters not listed on the agenda.

REVIEW AND PRIORITIZE AGENDA ITEMS

There were no requests to prioritize agenda items.



CONSENT CALENDAR

There were no public comments on the Consent Calendar.

Approval Items

- 1. Minutes of the Meeting April 6, 2023
- 2. CEQA Addendum No. 4 to Connect SoCal 2020 Programmatic Environmental Impact Report (State Clearinghouse No. 2019011061)
- 3. Transportation Conformity Determination of Proposed Final Connect SoCal 2020 Amendment 3 and 2023 Federal Transportation Improvement Program Consistency Amendment #23-03

Receive and File

- 4. Energy and Environment Committee Outlook and Future Agenda Items
- 5. Status Report on SCAG's Racial Equity Early Action Plan
- 6. Connect SoCal 2024: Equity Analysis Update Priority Equity Communities
- 7. Guiding Principles for Emerging Technology
- 8. Connect SoCal 2024: Local Data Exchange (LDX) Survey Results
- 9. SCAG Regional Travel Demand Model (ABM) Peer Review Meeting
- 10. Federal Performance Target Update

A MOTION was made (Denison) to approve the Consent Calendar. Motion was SECONDED (Clark) and passed by the following votes:

AYES: Alexander, Brock, Clark, Courtney, Crosswhite, Denison, Horne, Huff, D. Kalmick, J.

Kalmick, Lopez, Meister, Moran, Ortiz, Plancarte, and Stark (16)

NOES: None (0)

ABSTAINS: None (0)



INFORMATION ITEMS

11. Clean Transportation Technology Program Update; PEV Study and Clean Transportation Technology Compendium

There were no public comments on Item 11.

Alison Linder, Senior Planner, provided an update on SCAG's Clean Transportation Technology Program and stated she would be sharing her time with consultant Taylor Briglio, Clean Mobility Manager at Wildan. She stated Mr. Briglio was the project manager of the team that did SCAG's Passenger Electric Vehicle Site Sustainability Study.

Policy Committee members sought clarification on some of the acronyms used in the presentation/study. Additionally, members asked about the criteria that was used in the Suitability Analysis, if rail was considered in their study and about the resources available to support the deployment of the infrastructure. SCAG staff, Mr. Briglio and Sarah Jepson, Chief Planning Officer addressed the various questions posed by the members.

The comprehensive report, video recording and PowerPoint presentation can be found on SCAG's website.

12. Connect SoCal 2024: Policy Development Framework Update

There were no public comments on Item 12.

Camille Guiriba, SCAG Senior Regional Planner, provided an update on the Policy Development Framework. She shared the update included draft regional planning policies, which had been refined over several planning cycles to promote multimodal transportation investments and local development that aligns with the regional growth.

The comprehensive report, video recording and PowerPoint presentation can be found on SCAG's website.

13. Connect SoCal Regional Growth Vision & Local Data Exchange Evaluation

There were no public comments on Item 13.

Kevin Kane, PhD, SCAG Principal Regional Planner, provided an update on the Connect SoCal Regional Growth Vision and Local Data Exchange. He shared the draft plan release was in October.



The comprehensive report, video recording and PowerPoint presentation can be found on SCAG's website.

CHAIR'S REPORT

Vice Chair Plancarte welcomed the following new EEC members:

- Art Bishop, SBCTA
- Paul Courtney, SBCTA
- Stephanie Virgen, CVAG

Additionally, Vice Chair Plancarte provided an update on Connect SoCal Outreach, stating SCAG had concluded the in-person and virtual workshops for Connect SoCal that were held throughout the region in April and May 2023. He shared SCAG would present the highlights and findings from the Connect SoCal outreach to the Regional Council in July and would also ask the Executive/Administration Committee and Regional Council to approve an update to the Connect SoCal Policy Development Framework based on feedback received at the May Policy Committee meetings.

STAFF REPORT

Rachel Wagner, Government Affairs Officer, provided an update on the RHNA Reform Process and Schedule. She informed the members that the California Department of Housing and Community Development (HCD) was developing recommendations to reform the RHNA process, which would be provided in a report to the California State Legislature by December 31. Additionally, she stated that because this process involved stakeholder engagement, SCAG was seeking input from jurisdictions, stakeholders and the public on its draft RHNA reform recommendations through a brief public survey. In addition to the survey, she stated SCAG would hold a public listening session on June 22, with a second date still to be announced. She explained stakeholders could also submit comments at housing@scag.ca.gov which were due by June 30. Lastly, she stated SCAG would present its draft recommendations for review and approval to the Community, Economic and Human Development Committee at a special meeting in August and to the Regional Council for final approval on September 7.

ANNOUNCEMENTS

Policy Committee member Ortiz requested an update on talks with the Salton Sea Authority and also an update on the negotiations with the Colorado River Water and how that will impact sections of SCAGs region.





ADJOURNMENT

There being no further business, Vice Chair Plancarte adjourned the Energy and Environment Committee meeting at 11:33 a.m.

[MINUTES ARE UNOFFICIAL UNTIL APPROVED BY THE EEC] //

ENERGY AND ENVIRONMENT COMMITTEE ATTENDANCE REPORT

2022-23

			022-2	3											
MEMBERS	Representing	Jun	Jul	Aug	Sep	Oct	Nov	Dec	Jan	Feb	Mar	April	May	Jun	Total Mtg Attended To Date
Alexander, Damon L.	San Bernardino, SBCTA									1	0	1		1	3
Allen, Cindy	Long Beach, District 30	1	1		1	1	1		1	1	1	1		1	10
Beltran, Ana	Westmoreland, ICTC	0	0		0	1	1		0	1	0	0		0	3
Brock, Phil	Santa Monica, WSCCOG											1		1	1
Brotman, Daniel	Glendale, AVCJPA	1	1		0	1	1		1	1	0	1		0	7
Clark, Margaret	Rosemead, SGVCOG	1	1		1	1	1		1	1	1	1		1	10
Copeland, Robert	Signal Hill, GCCOG	1	1		1	1	1		1	1	0	1		1	9
Crosswhite, Jenny	Santa Paula, District 47									1	1	1		1	3
Davila, Maria	South Gate, GCCOG	0	0	D	0			D	1	0	0	0	D	0	1
Davis, Ned	Westlake Village, LVMCOG	1	0		0		1		0	0	1	0		0	3
Denison, Rick	Yucca Valley, SCBTA	1	0		0	1			1	0	1	0		1	5
Horne, Shari	Laguna Woods, OCCOG	1	1		1	1	1		1	0	1	1		1	9
Huff, Britt	Rolling Hills Estates, SCBCOG	1	1	Α	1	1	1	Α	1	1	1	1	Α	1	10
Kalmick, Dan	Huntington Beach, OCCOG	1	1		1	1	1		1	1	0	0		1	8
Kalmick, Joe	Seal Beach, District 20	1	1		1	1	1		1	1	1	0		1	9
Litster, Elaine	Simi Valley, VCOG	0	1		1	1			1	1	1	1		1	8
Lopez, Vianey	Ventura County								1	0	1	1		1	4
Meister, Lauren	West Hollywood, RC District 41										1	1		1	2
Moran, Cynthia	Chino Hills, SBCTA	1	0	R	1	1	1	R	0	1	0	0	R	1	6
Ortiz, Oscar	Indio, CVAG	0	0		0	1	1		1	1	1	1		1	7
Plancarte, Luis	Imperial County	1	1		1	1	1		1	1	0	1		1	9
Robertson, Deborah	Rialto, RC District 8	1	1	K	1	1	1	K	1	0	0	1	K	0	7
Sanchez-Palacios, Jeanette	Ventura, VCOG											1		0	1
Stark, Jennifer	Claremont, SGVCOG								0	1	1	1		1	4
Traut, Connor	Buena Park, OCCOG	1	1		1	1	1		1	0	1	1		0	8
Welty, Dale	Canyon Lake, WRCOG								1	1	1	1		0	4
Wilson, Edward H.J.	Signal Hill, GCCOG	0	0		0	1	1		1	1	1	1		Pac	cket Pg. 1

Attachment: EEC Attendance Sheet 2022-23 (Minutes of the Meeting - June 1, 2023)



AGENDA ITEM 2

REPORT

Southern California Association of Governments

July 6, 2023

To: Energy and Environment Committee (EEC)

EXECUTIVE DIRECTOR'S

APPROVAL

From: Sarah Jepson, Chief Planning Officer

213-236-1955, jepson@scag.ca.gov

Subject: Energy and Environment Committee Outlook and Future Agenda Items

Lone Ajise

RECOMMENDED ACTION:

Receive and File

STRATEGIC PLAN:

This item supports the following Strategic Plan Goal 1: Produce innovative solutions that improve the quality of life for Southern Californians.

EXECUTIVE SUMMARY:

The draft Policy Development Framework ("Policy Framework") for Connect SoCal 2024 was presented to the Energy and Environment Committee (EEC) on April 7, 2022. Following the Regional Council adoption of the Framework on June 2, 2022, staff developed a 12-month Committee Outlook for the EEC, to realize the goals and discussions committed to in the Policy Framework and develop consensus around the policy priorities that will become final recommendations in Connect SoCal 2024. For FY2023-24, the Committee Outlook for the EEC is forthcoming, reflecting outcomes of the 2023 Executive Administration Committee (EAC) Retreat. The Committee Outlook will be updated monthly as a receive and file item.

BACKGROUND:

Policy Development Framework for Connect SoCal 2024

The draft Policy Framework for Connect SoCal 2024 was presented to the EEC on April 7, 2022 and was adopted by the Regional Council at the June 2, 2022 meeting. The Policy Framework is intended to facilitate the engagement of SCAG's Policy Committees in the data, emerging issues and policy recommendations that will be presented in Connect SoCal 2024. In furtherance of the adopted Policy Framework, staff developed Committee Outlooks for each of the three Policy committees (CEHD, TC and EEC) organized around three areas: Connect SoCal, Local Assistance Program and Regional Updates.



Energy and Environment Committee Outlook

Building on the Policy Framework and the commitment to creating more transparency and engagement in the policy development process, staff is updating the agenda Outlook for the EEC for FY2023-24. The Committee Outlook organizes content into three programmatic areas:

- 1. Connect SoCal: Items within this area center on efforts to implement Connect SoCal 2020, updates on the plan development process for 2024, and discussion of key policy issues and emerging trends for the 2024 Connect SoCal. Presentations will offer best practices, lessons learned and emerging trends in key policy areas centered on environmental policies. Throughout FY2023-24, staff will continue to seek direction from the Energy and Environment Committee, focusing on current implementation efforts for Connect SoCal 2020 as well as status updates on the development of Connect SoCal 2024.
- 2. Local Assistance Program: In this programmatic area, staff provided informational and action items related to programs that provide assistance to regional and local partners. The main programs reviewed by the EEC committee included: the Sustainable Communities Program Call for Projects to support Civic Engagement, Equity and Environmental Justice Projects and the development of a Regional Advance Mitigation Planning White Paper and Policy Framework to align the future Greenprint tool with policy objectives. The committee will continue to monitor these efforts and receive periodic updates on the overall status of REAP 2 and funds available to local partners to support Connect SoCal implementation.
- 3. Regional Updates: This programmatic area focused on federal and state policies and programs, and research and analysis of regional issues that can inform better planning and decision-making around environmental issues. This included updates and review of the regional implications of the California Air Resource Board's Draft 2022 Scoping Plan, which assesses progress toward the statutory 2030 target to reduce greenhouse gas emissions, while laying out a path to achieving carbon neutrality no later than 2045.

The Committee Outlook is tracked to when the final 2024 Connect SoCal will be published. Staff will ensure that the various policy and strategy recommendations in Connect SoCal 2024 will be reviewed and discussed by SCAG's policy committees through April 2024. The topics and panels covered may change based on speaker availability, progress on the targeted programs, and other requests from the Committee Chair and Vice Chair as well as members.

The updated 12-Month Committee Outlook, reflecting the outcomes of the 2023 EAC Retreat, is forthcoming and will be included in future agendas.

FISCAL IMPACT:

Work associated with this item is included in the FY 23-24 Overall Work Program (810.0120.20: Planning Policy Development).



AGENDA ITEM 3

REPORT

Southern California Association of Governments

July 6, 2023

To: Executive/Administration Committee (EAC)

Community Economic & Human Development Committee (CEHD)

Energy & Environment Committee (EEC)

Transportation Committee (TC)

Regional Council (RC)

From: Hannah Brunelle, Senior Regional Planner

(213) 236-1907, brunelle@scag.ca.gov

Subject: REAP 2.0 Program Call for Applications Update

Kome Ajise

EXECUTIVE DIRECTOR'S

APPROVAL

RECOMMENDED ACTION FOR EAC:

Information Only - No Action Required

RECOMMENDED ACTION FOR CEHD, EEC, TC AND RC:

Receive and File

STRATEGIC PLAN:

This item supports the following Strategic Plan Goal 1: Produce innovative solutions that improve the quality of life for Southern Californians. 4: Provide innovative information and value-added services to enhance member agencies' planning and operations and promote regional collaboration.

EXECUTIVE SUMMARY:

Resolution No. 22-649-1 authorizes SCAG to receive and administer \$246,024,084 in Regional Early Action Planning Grant Program of 2021 (REAP 2.0) funds from the State of California. REAP 2.0 is managed by the California Department of Housing and Community Development (HCD), the Governor's Office of Planning and Research (OPR), the Strategic Growth Council (SGC), and the California Air Resources Board (CARB). SCAG anticipates the final approval of the full grant award by HCD this month. REAP 2.0 supports transformative planning and implementation activities and accelerates infill development that facilitates housing supply, choice, and affordability, to reduce Vehicle Miles Traveled (VMT), support Affirmatively Furthering Fair Housing (AFFH), and advance implementation of the region's Sustainable Communities Strategy (SCS).

SCAG's REAP 2.0 program includes six Calls for Applications to provide local agencies and eligible applicants across the SCAG region multiple opportunities to access funding in different program areas and also supports regional programs to implement Connect SoCal. This report provides a



progress update for SCAG's REAP 2.0 program and a summary of the status of each Call for Applications.

BACKGROUND:

The REAP 2.0 program was established as part of the 2021 California Comeback Plan under AB 140. REAP 2.0 builds on the success of REAP 2019 (REAP 1.0) and expands the program focus by integrating housing and climate goals, and allows for broader planning and implementation investments, including infrastructure investments supporting infill development to facilitate housing supply, choice, and affordability.

SCAG's REAP 2.0 program combines coordinated and transformative actions aligning transportation and housing development by investing in innovative finance, land use, and transportation strategies to help achieve California's housing and greenhouse gas emission reduction goals. SCAG's program includes three major program areas: The Early Program Initiatives (EPIs), Programs to Accelerate Transformative Housing (PATH), and the Transportation Partnership Programs (TPP). The three major program areas in SCAG's REAP 2.0 program work together to meet the REAP 2.0 objectives and support implementation of SCAG's adopted Connect SoCal.

Over the last 18 months, SCAG staff, under the direction of the policy committees, the EAC, and the RC, has worked to develop a comprehensive REAP 2.0 program. Major milestones in the program development process include the following:

- February 3, 2022, the Regional Council (RC) authorized staff to apply for the REAP 2.0 advance funding to support outreach and program development, including hiring required limited-term staff.
- July 7, 2022, the RC adopted the REAP 2.0 Program Framework including guiding principles and the identification of major programmatic areas to guide SCAG's grant proposal.
- October 6, 2022, the Executive/Administration Committee (EAC) reviewed the comprehensive REAP 2.0 Draft Proposed Budget.
- November 30, 2022, the EAC, on behalf of the RC, authorized SCAG to apply for the full REAP 2.0 funding and authorized the acceptance of the full REAP 2.0 funds.
- December 29, 2022, SCAG submitted the full REAP 2.0 application ahead of the December 31, 2022, deadline.
- June 11, 2023, SCAG received a preliminary staff level approval of the REAP 2.0 application from HCD and is subject to final approval by the HCD Internal Loan Committee.

REAP 2.0 CALL FOR APPLICATIONS SUMMARY

SCAG is sub-allocating 80 percent of the full REAP 2.0 grant award for partner-led projects, to ensure projects can be delivered efficiently and effectively, while reducing SCAG's administrative costs. SCAG is releasing six Calls for Applications to provide eligible applicants multiple



opportunities to access funding across different program areas. A summary of SCAG's Calls for Application is as follows:

Call for Applications	Funding Amount	Release Date	Closing Date	Regional Council Approval
County Transportation Commission (CTC) Partnership Program	\$80,000,000	April 2023	May 2023	July 2023
Sub-Regional Partnership Program 2.0 (SRP 2.0)	\$23,084,008	April 2023	June 2023	September 2022
Sustainable Communities Program – Civic Engagement, Equity, and Environmental Justice (SCP CEEEJ)	\$5,000,000*	April 2023	June 2023	September 2023
PATH - Pilot Program: Housing Infill on Public and Private Lands (HIPP)	\$8,835,000	May 2023	July 2023	October 2023
PATH - Notice of Funds Available: Funding for Lasting Affordability (NOFA)	\$45,000,000	June 2023	July 2023	October 2023
PATH - Pilot Program: Regional Utilities Supporting Housing (RUSH)	\$35,000,000	Summer 2023	Fall 2023	Early 2024

*\$2 million in Senate Bill 1 (SB1) funding

To promote the Calls for Applications, SCAG implemented various outreach activities, complemented by offering multiple forms of technical assistance to help facilitate the process for applicants. The programs were promoted through SCAG newsletters, targeted emails, and presentations to external meeting groups. Outreach included program-specific application workshops to review eligibility, application requirements, and scoring. Each program also offered office hours to provide one-on-one support to applicants.

The County Transportation Commission (CTC) Partnership Program

The CTC Partnership Program connects infill housing to daily services and increases travel options that support multimodal communities to shift travel modes. On April 12, 2023, SCAG released the CTC Partnership Program Call for Applications. Prior to closing the Call on May 9, 2023, SCAG held an application workshop and made office hours available to applicants. SCAG received a total of 37 projects totaling over \$115 million. SCAG recommends funding 33 projects and is seeking approval of the recommended project award list from the RC. With the CTC Partnership Program, SCAG will fund a diverse set of transformative planning and implementation projects that expand access, increase mobility options, bring jobs and housing closer together, and achieve a more sustainable growth pattern across the region.



Programs to Accelerate Transformative Housing (PATH)

PATH supports strategies to accelerate infill development leading to increased housing supply, choice, and affordability while also reducing VMT. The PATH program includes three Calls for Applications, including the Housing Infill on Public and Private Lands (HIPP), Notice of Funds Available: Funding for Lasting Affordability (NOFA), and Regional Utilities Supporting Housing (RUSH).

On May 10, 2023, SCAG released the HIPP program, a competitive Call for Applications to support eligible applicants in scaling up development of available land and implementing large corridor-wide or area-wide infill housing policies and initiatives. The HIPP program has an estimated budget of \$8 million and will accept applications through July 10, 2023. On June 7, 2023, SCAG released the NOFA for Lasting Affordability, a competitive Call for Applications to provide support for innovative housing finance, trust funds, catalyst funds, and new permanent funding sources. The NOFA for Lasting Affordability has an estimated budget of \$45 million and will accept applications through July 31, 202. To support applicants, SCAG staff are available for regular office hours to respond to questions and discuss projects proposed throughout the application periods. For both NOFA and HIPP, SCAG staff hosted application workshops and posted the recording along with Q&A responses on the program webpage.

The Regional Utilities Supporting Housing (RUSH) program focuses on investments in utility infrastructure planning and capital improvements that will support jurisdictions in meeting the housing production goals. On Friday, April 28, SCAG hosted the Regional Utilities Supporting Housing (RUSH) Industry Forum, in partnership with PlaceWorks and the Urban Land Institute of Los Angeles (ULI/LA). The RUSH Industry Forum brought together thought leaders from Southern California and across the country for recommendations to implement the basic utility infrastructure needed for housing: water, wastewater, stormwater management and electricity. The outcomes of the RUSH Industry Forum will help guide the delivery of SCAG's RUSH grant program. The RUSH Call for Applications is expected to be released in late summer 2023.

Early Program Initiatives (EPIs)

The EPIs tie this work together by building capacity for planning innovation across the region through advancements in community engagement and partnerships, data driven decision making, and performance measurement and monitoring. The Sustainable Communities Program - Civic Engagement, Equity and Environmental Justice (SCP CEEEJ) released the Call for Applications on April 12, 2023. The Call closed on June 5, 2023, and SCAG received 17 applications totaling \$6.9 million. SCAG is currently evaluating applications and anticipates taking the recommended project list to the RC in September 2023. The Sub-Regional Partnership 2.0 (SRP 2.0) Call for Applications opened April 12 and closed May 31, 2021, with extensions granted to several subregional partners through June 30, 2023. SCAG is currently evaluating submitted applications to determine eligibility with REAP 2.0 objectives and will work closely with subregional partners on next steps. The SRP 2.0





Program is noncompetitive and makes \$23 million available to sub-regional councils of governments for eligible activities supporting member cities and counties implementing housing element work plans.

Local agencies and eligible applicants are encouraged to review individual program guidelines and apply for SCAG's REAP 2.0 programs. Applications and program guidelines are available on SCAG's REAP 2.0 website.

NEXT STEPS:

In July, SCAG anticipates its full REAP 2.0 application will be approved by the State allowing staff to proceed with projects approved by the RC. Staff will provide regular updates to the RC and Policy Committees on the REAP 2.0 program and any changes to the grant budget will be processed through SCAG's budget amendment procedures.

FISCAL IMPACT:

The funding for this program has been included in the REAP 2.0 work plan. Funding is subject to REAP 2.0 funding approval from the California Department of Housing and Community Development.

ATTACHMENT(S):

1. PowerPoint Presentation - REAP 2.0 Program Update



REAP 2.0 PROGRAM UPDATE

July 2023

WWW.SCAG.CA.GOV

REAP 2.0 Schedule Updates

Action	Timeline
SCAG received preliminary staff level approval from HCD on the full application	June 11, 2023
SCAG MOU development	Mid-Late Summer 2023
Anticipated Standard Agreement (SA) approval	End of July
Anticipated State announcement of REAP 2.0 awards	End of July
Template MOUs ready	Fall 2023*

*Pending State Approval of Full SCAG Program

REAP 2.0 Call for Applications Schedule

Call for Applications	Funding Amount	Release Date	Closing Date	Regional Council Approval
County Transportation Commission (CTC) Partnership Program	\$80,000,000	April 2023	May 9, 2023	July 2023
SRP 2	\$23,084,008	April 2023	June 2023	September 2022
Sustainable Communities Program – Civic Engagement, Equity, and Environmental Justice (SCP CEEEJ)	\$5,000,000*	April 2023	June 5, 2023	September 2023
HIPP Pilot (Housing Infill on Public and Private Lands)	\$8,835,000	May 2023	July 10, 2023	October 2023
NOFA For Lasting Affordability	\$45,000,000	June 2023	July 31, 2023	October 2023
RUSH Pilot (Regional Utilities Supporting Housing)	\$35,000,000	Summer 2023	Fall 2023	Early 2024

*\$3 million from SB1



THANK YOU!

For more information, please visit:

https://scag.ca.gov/reap2021

Hannah Brunelle Brunelle@scag.ca.gov



AGENDA ITEM 4

REPORT

Southern California Association of Governments

July 6, 2023

To: Executive/Administration Committee (EAC)

Community Economic & Human Development Committee (CEHD)

Energy & Environment Committee (EEC)

Transportation Committee (TC)

Regional Council (RC)

From: Sarah Dominguez, Planning Supervisor

(213) 236-1918, dominguezs@scag.ca.gov

Subject: Connect SoCal 2024: Policy Framework

Kome Ajise

EXECUTIVE DIRECTOR'S

APPROVAL

RECOMMENDED ACTION FOR EAC:

Recommend that the Regional Council adopt the updated Policy Framework for Connect SoCal 2024.

RECOMMENDED ACTION FOR RC:

Adopt the updated Policy Framework for Connect SoCal 2024.

RECOMMENDED ACTION FOR CEHD, EEC AND TC:

Receive and File.

STRATEGIC PLAN:

This item supports the following Strategic Plan Goal 1: Produce innovative solutions that improve the quality of life for Southern Californians.

EXECUTIVE SUMMARY:

In June 2022, SCAG's Regional Council adopted a Policy Development Framework for Connect SoCal 2024 which documented the policy priorities and outlined a structure for continued policy development and leadership for plan development. This update to the Policy Framework advances those priorities and confirms the direction for Connect SoCal 2024 in advance of a draft plan release in October 2023.

BACKGROUND:

What is Connect SoCal 2024?

As required by federal and state law, SCAG prepares a long-range Regional Transportation Plan/Sustainable Communities Strategy (RTP/SCS) every four years which provides a vision for integrating land use and transportation for increased mobility and more sustainable development.



SCAG's next RTP/SCS, Connect SoCal 2024, will incorporate important updates of fundamental data, enhanced strategies and investments based on, and intended to strengthen, the plan adopted by the SCAG Regional Council in 2020.

What is the Policy Development Framework?

In July 2021, the Executive Administration Committee directed staff to develop a Policy Development Framework for Connect SoCal 2024 that "identifies priority policy issues for deeper discussion and establishes a sub-committee structure for policy education, engagement, and consensus building to guide visionary policy development¹".

In June 2022, the Regional Council adopted the Policy Development Framework for Connect SoCal 2024 that identified the draft Vision and Goals for the plan, identified key policy priorities, outlined the structure for advancing policies through the three SCAG Policy Committees and established the Connect SoCal 2024 Special Subcommittees that concluded in Spring of this year.

Policy Framework Update

Over the past year, each Policy Committee have reviewed and discussed fundamental policy and technical aspects of plan development. The Special Connect SoCal 2024 Subcommittees dug deeper into three intersectional topics: Next Generation Infrastructure, Resilience and Conservation, and Racial Equity and Regional Planning to develop white papers and recommendations. Then from April to June, SCAG conducted outreach and engagement activities and heard from thousands of stakeholder and community members throughout the region about their current challenges and priorities for the future. The direction and feedback from these avenues, in addition to ongoing engagement with stakeholders through SCAG's working group and technical advisory committees, are being incorporated in the development of the draft Connect SoCal 2024.

This update to the Policy Framework reflects specific elements of direction and feedback received over the past year. First, an update to the Goals and Vision (based on public outreach and engagement), a methodology for Priority Equity Communities (based on engagement with stakeholders and direction from Policy Committee members) and finally, a set of Regional Planning Policies (based on direction from the standing Policy Committees and special Connect SoCal Subcommittees and review by stakeholders in April 2023).

Vision and Goals: During April - June 2023, SCAG conducted public outreach and engagment activities including, but not limited to public workshops and a public survey. The full findings are discussed in a July 2023 staff report to the SCAG Policy Committees and will inform plan development in a myriad of ways. While most of the top responses and comments were currently reflected in either the Vision or Goals, there were two prominent themes expressed in both the survey and workshop comments that weren't reflected.

¹ https://scag.iqm2.com/Citizens/FileOpen.aspx?Type=1&ID=2256&Inline=True



Vision: One of the top responses in the public survey of over 3,600 respondents when asked about envisioning the region in 2050 was: "A region that is prosperous, with economic opportunity for all residents." The plan Vision has been updated to include "prosperous".

Goals: One prominent workshop comment theme and top response in the survey was about resource use ("Sustainable in its use of resources"; "More sustainable designs to conserve water and energy in residential and public spaces"). An environment subgoal has been updated to reflect the aim to "enable more sustainable use of energy and water."

Priority Equity Communities: SCAG has developed a new, flexible equity area definition, called Priority Equity Communities, to comply with statutory requirements and support SCAG equity efforts beyond the Plan. This methodology has been developed and reviewed by stakeholders and members of the public during the Connect SoCal 2024 outreach and engagement, as well as direction from the Energy and Environment Committee.

Regional Planning Policies: The draft Regional Planning Policies were presented in June 2023 to each SCAG Policy Committee. The set of policies included in this framework incorporates feedback received at those meetings. Specifically, a policy to addresses safety and personal security on transit has been added to the Safety category.

Next Steps

SCAG staff are seeking approval of the Policy Framework to confirm the approach for the plan and the use of the Regional Planning Policies and Priority Equity Communities methodology before these elements are used for development of Implementation Strategies and analysis, respectively, for the draft Connect SoCal 2024. A release of the draft Connect SoCal 2024 is anticipated in October 2023 with a final plan adoption anticipated for April 2024.

FISCAL IMPACT:

Work associated with this item is included in the FY 22-23 Overall Work Program (310.4874.01: Connect SoCal Development).

ATTACHMENT(S):

1. Policy Framework for Connect SoCal 2024

Policy Framework for Connect SoCal 2024

JULY 2023 UPDATE

Originally approved by the Regional Council on June 2, 2022 as a Policy Development Framework, this document carried forward the existing Policy Priorities that will be reflected in Connect SoCal 2024, SCAG's 2024-2050 Regional Transportation Plan/Sustainable Communities Strategy (RTP/SCS). It also outlined a policy development leadership structure and outlook to foster policy education, engagement, consensus building and decision-making.

This July 2023 update serves to confirm the direction for Connect SoCal 2024 in advance of the draft plan release in October 2023. The changes reflect feedback on plan elements from stakeholders and the general public as well as discussions with and direction from SCAG leadership, including the regular Policy Committees and the Connect SoCal 2024 Special Subcommittees. The major changes in this version can be found in the additions of the "Connect SoCal 2024: Policy Structure" and "Priority Equity Communities" sections which serve to advance the previously set Policy Priorities.

DRAFT PLAN VISION AND GOALS

In January 2022, staff began engaging with stakeholders through the Regional Planning Working Groups and the Technical Working Group on the draft Vision and Goals for Connect SoCal 2024. Their feedback informed the original draft Vision and Goals which were further modified based on public outreach and engagement in Spring 2023. Changes to the Vision and Goals since the June 2022 adopted version of this framework, based on public outreach and engagement, are noted in **bold**.

The draft Vision is meant to capture what we want the region to be by 2050 and is supported by four draft Goals, each centered around a key theme (Mobility, Communities, the Environment, and the Economy). These goals are each further defined by supporting sub-Goals.

DRAFT VISION

A healthy, **prosperous**, accessible and connected region for a more resilient and equitable future.

DRAFT GOALS

Mobility: Build and maintain a robust transportation network.

- Support investments and programs that are well-maintained and operated, coordinated, and resilient, and result in improved safety and air quality.
- Ensure reliable, accessible, affordable, and quality travel options while striving to enhance equity in transportation resources offered in underserved communities.
- Plan for people of all ages, abilities, and backgrounds.

Communities: Develop, connect, and sustain communities that are livable and thriving.

• Reinforce vibrant, human-centered communities in urban, suburban, and rural settings to increase mobility options and reduce travel distances.

- Produce and preserve a diversity of housing types to improve affordability, accessibility, and choices for all.
- Foster inclusive communities free from barriers that restrict access to opportunity, and actively seek to reduce racial and economic disparities.

Environment: Create a healthy region for the people of today and tomorrow.

- Develop communities that are resilient and can mitigate, adapt to, and respond to chronic and acute stressors and disruptions, such as climate change.
- Integrate the region's development pattern and transportation network to improve air quality, reduce greenhouse gas emissions and enable more sustainable use of energy and water.
- Conserve and restore the region's natural and agricultural resources.

Economy: Support a sustainable, efficient, and productive regional economic environment that provides opportunities for all.

- Provide physical and digital infrastructure to improve access to education, vocational training, jobs, financial systems, and to foster the growth of small businesses in underserved communities.
- Advance a resilient and efficient goods movement system that supports the economic vitality of the region, attainment of clean air, and quality of life for our communities.
- Improve regional multimodal transportation system infrastructure and efficiency to enhance the region's global economic competitiveness.

POLICY PRIORITIES

The Draft Policy Priorities are based upon policy direction established in Connect SoCal 2020 and recent Regional Council actions to address three of the emerging issues facing the region.

EMERGING ISSUES

There are three salient and interconnected challenges facing our region: equity, resilience, and the economy. Actions by SCAG's Regional Council since the adoption of Connect SoCal 2020 provide a policy foundation for work on the next plan and expanded policy focus on these emerging issue areas.

Equity

On July 2, 2020, the Regional Council adopted Resolution No. 20-623-2¹ on Racial and Social Justice, affirming SCAG's commitment to meaningfully advance justice, equity, diversity and inclusion, and establishing the Special Committee on Equity and Social Justice to advance social justice throughout the agency.

On May 6, 2021, the Regional Council adopted the Racial Equity Early Action Plan², the purpose of which is to guide and sustain SCAG's regional leadership in service of equity and social justice. It reflects discussions and feedback provided to the Special Committee on the definition of equity and overarching goals and strategies to advance racial equity through SCAG's policies, practices, and activities.

¹ https://scag.ca.gov/sites/main/files/file-attachments/rc070220agn01.pdf?1602368143

² https://scag.ca.gov/sites/main/files/file-attachments/rc050621fullpacket.pdf#page=91

Resilience

On January 7, 2021, the Regional Council adopted Resolution No. 21-628-1³ on Climate Change Action that affirms a climate change crisis in Southern California and identifies actions for SCAG to undertake, including: developing a regional resilience framework, initiating a regional climate planning network, and developing a regional advanced mitigation program (RAMP). On October 12, 2022 the Regional Council also adopted a Water Action Resolution that called on local and regional partners to join together to adopt an "all of the above" response to the drought and water shortage emergency. Resolution No. 22-641-3⁴ requires SCAG to identify, recommend and integrate into Connect SoCal 2024 policies and strategies to align investments in water infrastructure with housing needs and the adopted growth forecast and development pattern.

Economy

On July 1, 2021, the Regional Council adopted the Inclusive Economic Recovery Strategy (IERS) Final Report and Recommendations⁵, which identifies five core principles to drive SCAG's work and to act as a lens for identifying recommendations:

- 1. Center the economic recovery strategy on racial and gender equity; focusing in reducing the racial wealth gap;
- 2. Focus on rebuilding the middle class with high road employment;
- 3. Ensure that all strategies contribute to a climate ready region;
- 4. Tailor strategies to the needs of both industry sectors and geographic subregions; and
- 5. Bring new and diverse voices to the table.

On February 4, 2021, the Regional Council adopted Resolution No. 21-629-2⁶ to establish a Broadband Action Plan to assist in bridging the digital divide. The Broadband Action Plan includes incorporating broadband planning, data and research findings, and strategies, as appropriate, into existing SCAG programs and future RTP/SCS strategies.

CONNECT SOCAL 2024: POLICY STRUCTURE

Connect SoCal 2020 was organized by a Core Vision and Key Connections. Many of the policies and strategies summarized as the Core Vision are reflective of the policies and projects developed at the local level and gathered by SCAG through the plan development process (through the Local Data Exchange with local jurisdictions and Project List submissions from County Transportation Commissions). Key Connections, in contrast, identified critical regional strategies to "close the gap" between what could be accomplished through intensification of core planning strategies alone, and what needed to be done to meet increasingly aggressive greenhouse gas reduction goals.

Many of these locally driven projects and policies will be carried forward into Connect SoCal 2024 but organized instead by Regional Planning Policies and Implementation Strategies. This change will allow SCAG to better reflect the breadth of issue areas within Connect SoCal 2024, integrate the emerging issue

³ https://scag.ca.gov/sites/main/files/file-attachments/rc010721fullpacket.pdf#page=12

⁴ https://scaq.ca.gov/sites/main/files/file-attachments/scaq-resolution-22-647-3-water-final.pdf

⁵ https://scaq.ca.gov/sites/main/files/file-attachments/rc070121fullpacket.pdf#page=13

⁶ https://scag.ca.gov/sites/main/files/file-attachments/rc020421fullpacket.pdf#page=13

areas within the RTP requirements and to better support partners in demonstrating alignment with the regional plan.

- **Regional Planning Policies**: will carry on the intent of the *Core Vision* and *Key Connections* to articulate broad and established regional policies or best practices for land use and transportation planning. CTCs or local jurisdictions can point to these policies to establish alignment with the RTP/SCS. The list of Regional Planning Policies is included in Appendix 1.
- **Implementation Strategies** will be priorities for SCAG efforts in fulfilling or going beyond the Regional Planning Policies to support the region in "closing the gap" in order to reach plan goals. The list of Implementation Strategies will be included in the draft plan release and will align with categories of Regional Planning Policies.

The below chart articulates how SCAG will carry forward the Core Vision, Key Connections and other policy areas of Connect SoCal 2020 into this new Regional Planning Policies organization. There are also several new policy areas based on recent Regional Council Resolutions or discussions and direction from Policy Committee members.

Connect SoCal 2020	Change	Connect SoCal 2024
CORE VISION	-	REGIONAL PLANNING POLICIES
Sustainable Development	-	Mobility • System Preservation and
System Preservation & Resilience	-	Resilience Complete Streets
Demand & System Management	-	 Transit and Multimodal Integration
Transit Backbone	-	Transportation Demand Management
Complete Streets	-	 Transportation System Management
Goods Movement	-	Technology Integration*Safety
KEY CONNECTIONS	-	 Funding the System/User Pricing
Smart Cities & Job Centers	Merged under "Transportation Demand Management" and "Technology Integration"	 Communities Priority Development Areas Housing the Region* 15 Minute Communities*
Housing Supportive Infrastructure	Broadened to "Housing the Region"	Equitable Engagement and Decision-Making *
Go Zones	Merged under "Transportation Demand Management"	Environment • Sustainable Development
Accelerated Electrification	Revised and Merged under "Clean Technology"	Air Quality Clean Transportation
Shared Mobility & Mobility as A Service (MaaS)	Revised and Merged under "Transit and Multimodal Integration"	Natural and Working Lands Preservation Climate Resilience Economy

Goods Movement
Broadband*
 Universal Basic Mobility*
 Workforce Development *
Tourism

^{*} New policy area for Connect SoCal 2024

PRIORITY EQUITY COMMUNITIES

SCAG continues to affirm its commitment to advancing justice, equity, diversity, and inclusion throughout Southern California by working to operationalize racial equity through regional planning functions. In order to implement the policy direction noted above in the "Emerging Issues" section into Connect SoCal 2024 development, staff have prepared a new approach for Connect SoCal 2024's Equity Analysis that is grounded on best practices and extensive internal and external stakeholder input. This method for defining Priority Equity Communities (formerly Environmental Justice areas, Disadvantaged Communities and Communities of Concern) frames and focuses the Equity Analysis on populations that have been historically marginalized and are susceptible to inequitable outcomes.

On June 1, 2023, staff shared a report to the EEC on this final proposed approach for identifying an equity area for the SCAG region for use in the Connect SoCal 2024 Equity Analysis. Staff propose replacing the three equity communities (i.e., Environmental Justice Areas, SB 535 Disadvantaged Communities, and Communities of Concern) with a new, flexible equity area definition, called Priority Equity Communities, to comply with statutory requirements and support SCAG equity efforts beyond the Plan. Priority Equity Communities are census tracts in the SCAG region that have a greater concentration of populations that have been historically marginalized and are susceptible to inequitable outcomes based on several socioeconomic factors.

Staff propose determining a census tract as a Priority Equity Community if there is a concentration above the county average of:

- 1. **BOTH** low-income households⁷ and people of color; OR
- 2. **EITHER** low-income households or people of color AND of four or more of the following:
 - i. Vulnerable Ages⁸
 - ii. People with Disabilities
 - iii. People with Limited English Proficiency
 - iv. Limited Vehicle and Transit Access⁹
 - v. People without a High School Diploma
 - vi. Single Parent Households
 - vii. Housing Cost Burdened Households

⁷ Households with an income less than or equal to twice the federal "poverty level"

⁸ Older adults over 65 years old and youth under 18 years old

⁹ Households with more people than vehicles owned not located near a High-Quality Transit Corridor

With the proposed approach and using data from the U.S. Census Bureau American Communities Survey five-year estimates (2017-2021), Priority Equity Communities cover approximately 49 percent of the region's population.

Priority Equity Communities will be used to conduct analysis for the Connect SoCal 2024 Equity Analysis. In continuing to affirm its commitment to advancing justice, equity, diversity, and inclusion throughout Southern California, staff will also explore opportunities to incorporate Priority Equity Communities in planning practices and to advance equity through the policies and strategies in the Plan.

POLICY DEVELOPMENT: LEADERSHIP & OUTLOOK

Policy discussions that occur during SCAG's Policy Committee meetings provide valuable direction to staff on areas for further research, potential strategies to address regional challenges, and priorities for what to include in the proposed plan.

Staff have brought forward informational and discussion items related to the relevant Regional Planning Policies; highlighting context and data from staff research; perspectives from academics, researchers or policy experts; and insights from local practitioners. Presentations have also focused on current subregional efforts and best practices to address Connect SoCal 2020 implementation, as well as emerging trends and new issues related to each Regional Planning Policy. The plan issue areas organized by Policy Committee are outlined in the table below.

MAIN POLICY COMMITTEES

TRANSPORTATION COMMITTEE	ENERGY AND ENVIRONMENT COMMITTEE				
 Mobility System Preservation and Resilience Complete Streets Transit and Multimodal Integration Transportation Demand Management Transportation System Management Technology Integration Safety Funding the 	Environment	 Sustainable Development Air Quality Clean Transportation Natural and Working Lands Preservation Climate Resilience 			
System/User Pricing Economy Goods Movement Broadband Universal Basic Mobility Tourism	Workforce Development Tourism	 Environmental Compliance PEIR Transportation Conformity Environmental Justice SB 375 Technical Methodology 			

JOINT POLICY COMMITTEE

The issues facing the region are intersectional and often do not neatly fit within one committee. For that reason, it is occasionally necessary to hold a Joint Policy Committee meeting of members from all three Policy Committees (Transportation; Community, Economic, Human Development; and Energy and Environment) to share pertinent information, discuss key plan development issues or seek coordinated actions or recommendations.

SPECIAL CONNECT SOCAL 2024 SUBCOMMITTEES

To help dive deeper into key areas for Connect SoCal, SCAG established three new subcommittees: Next Generation Infrastructure, Resilience and Conservation, and Racial Equity and Regional Planning.

These three subcommittees were comprised of members from across the region. They met between September 2022 and February 2023 and prepared recommendations to SCAG Policy Committees on how to address these emerging issues within Connect SoCal 2024. The findings and recommendations from those subcommittees will be used to inform ongoing policy development discussions at each Policy Committee. The final White Papers along with agendas and materials from each subcommittee meeting can be found at their respective page at https://scag.ca.gov/meetings-subcommittees.

Appendix 1: SCAG Connect SoCal 2024: Draft Regional Planning Policies

The Regional Planning Policies establish broad regional policies for integrated land use and transportation planning and identify the path towards realizing the vision of Connect SoCal. The below policies are meant to guide decision making for both SCAG and partner agencies as we work towards a sustainable, equitable, and resilient future for the region. It is also intended to be used as a resource by County Transportation Commissions or local jurisdictions to demonstrate alignment with the RTP/SCS by referring to specific policies when seeking resources from state or federal programs.

Per Government Code §65080(b)(2)(K), SCAG's Sustainable Communities Strategy does not regulate the use of land, nor shall it be interpreted as superseding the exercise of the land use authority of cities and counties in the region. The guidance provided in these Regional Planning Policies is meant to support local jurisdictions in future General Plan updates to help in implementing the regional vision of Connect SoCal 2024.

In summary, carrying forward the below set of policies at the regional and local level will be critical in implementing the vision represented by Connect SoCal 2024.

* (asterisk) in policies denotes terms that are defined in the glossary at the end of this document

MOBILITY

System Preservation and Resilience

- 1. Prioritize repair, maintenance, and preservation of the SCAG region's existing transportation assets first, following a "Fix-It-First" principle.
- 2. Promote transportation investments that advance progress toward the achievement of asset management targets, including for National Highway System pavement and bridge condition and transit assets (rolling stock, equipment, facilities, and infrastructure).

Complete Streets

- 3. Pursue the development of complete streets that comprise a safe multi-modal network with flexible use of public rights-of-way for people of all ages and abilities using a variety of modes (e.g., people walking, biking, rolling, driving, taking transit).
- 4. Ensure the implementation of complete streets that are sensitive to urban, suburban, or rural contexts and improve transportation safety for all, but especially vulnerable road users (e.g., older adults, children, pedestrians, bicyclists, etc.).
- 5. Facilitate the implementation of complete streets and curb space management strategies that accommodate and optimize new technologies and micromobility devices, first/last mile connections to transit, and last mile delivery.
- 6. Support implementation of complete streets improvements in Priority Equity Communities*, and particularly with respect to Transportation Equity Zones*, to enhance mobility, safety, and access to opportunities.

Transit and Multimodal Integration

- 7. Encourage and support the implementation of projects both physical and digital that facilitate multimodal connectivity, prioritize transit and shared mobility, and result in improved mobility, accessibility, and safety.
- 8. Support connections across the public, private, and nonprofit sectors to develop transportation projects and programs resulting in improved connectivity.

- 9. Encourage residential and employment development in areas surrounding existing and planned transit/rail stations.
- 10. Support the implementation of transportation projects in Priority Equity Communities, and particularly with respect to Transportation Equity Zones, to enhance mobility, safety, and access to opportunities.
- 11. Create a resilient transit and rail system by preparing for emergencies and the impacts of extreme weather conditions.

Transportation Demand Management

- 12. Encourage the development of transportation projects that provide convenient, cost-effective and safe alternatives to single-occupancy vehicle travel (e.g., trips made by foot, on bikes, via transit, etc.).
- 13. Encourage jurisdictions and TDM practitioners to develop and expand local plans and policies to promote alternatives to single occupancy vehicle travel for residents, workers, and visitors.
- 14. Encourage municipalities to update existing (legacy) TDM ordinances by incorporating new travel modes and new technology, and by incorporating employment and residential sites of certain populations, for example employers who have less than 250 employees (below the 250 or more employees threshold identified in AQMD's Rule 2202).

Transportation System Management

- 15. Pursue efficient use of the transportation system using a set of operational improvement strategies that maintain the performance of the existing transportation system instead of adding roadway capacity.
- 16. Prioritize transportation investments that increase travel time reliability, including build-out of the regional express lanes network.

Technology Integration

- 17. Support the implementation of technology designed to provide equal access to mobility, employment and economic opportunity, education, health and other quality of life opportunities for all residents within the SCAG region.
- 18. Advocate for data sharing between the public and private sectors to effectively evaluate the services' benefits and impacts on communities while protecting data security and privacy.
- 19. Advocate for technology that is adaptive and responsive to ensure that it remains up to date to meet the evolving needs of users and stakeholders.
- 20. Promote technology that has the capacity to facilitate economic growth, improve workforce development opportunities, and enhance safety and security.
- 21. Proactively monitor and plan for the development, deployment, and commercialization of new technology as it relates to integration with transportation infrastructure.

Safety

- 22. Eliminate transportation-related fatalities and serious injuries on the regional multimodal transportation system.
- 23. Integrate the assessment of equity into the regional transportation safety and security planning process, focusing on the analysis and mitigation of disproportionate impacts on disadvantaged communities.
- 24. Support innovative approaches for addressing transit safety and security issues so that impacts to transit employees and the public are minimized and those experiencing issues (e.g., unhoused persons) are supported.

25. Support the use of transportation safety and system security data in investment decision-making, including consideration of new highway and transit/rail investments that would address safety and security needs.

Funding the System/User Pricing

- 26. Promote stability and sustainability for core state and federal transportation funding sources.
- 27. Establish a user fee-based system that better reflects the true cost of transportation, provides firewall protection for new and existing transportation funds, and equitable distribution of costs and benefits.
- 28. Pursue funding tools that promote access to opportunity and support economic development through innovative mobility programs.
- 29. Promote national and state programs that include return-to-source guarantees while maintaining flexibility to reward regions that continue to commit substantial local resources.
- 30. Leverage locally available funding with innovative financing tools to attract private capital and accelerate project delivery.
- 31. Promote local funding strategies that maximize the value of public assets while improving mobility, sustainability, and resilience.

COMMUNITIES

15 Minute Communities

- 32. Promote 15-minute communities as places with a mix of complementary land uses and accessible mobility options that align with and support the diversity of places (or communities) across the region where residents can either access most basic, day-to-day needs within a 15-minute walk, bike ride, or roll from their home or as places that result in fewer and shorter trips because of the proximity of complementary land uses.
- 33. Support communities across the region to realize 15-minute communities through incremental changes that improve equity, quality of life, public health, mobility, sustainability and resilience, and economic vitality.
- 34. Encourage efforts that elevate innovative approaches to increasing access to neighborhood destinations and amenities through an array of people-centered mobility options.

Housing the Region

- 35. Encourage housing development in areas with access to important resources (economic, educational, health, social, and similar) and amenities to further fair housing access and equity across the region.
- 36. Encourage housing development in transit-supportive and walkable areas to create more interconnected and resilient communities.
- 37. Support local, regional, state, and federal efforts to produce and preserve affordable housing while meeting additional housing needs across the region.
- 38. Prioritize communities that are vulnerable to displacement pressures by supporting community stabilization and increasing access to housing that meets the needs of the region.
- 39. Promote innovative strategies and partnerships to increase homeownership opportunities across the region with an emphasis on communities who have been historically impacted by redlining and other systemic barriers to homeownership for people of color and other marginalized groups.
- 40. Advocate for and support programs that emphasize reducing housing cost burden (for renters and homeowners), with a focus on the communities with the greatest need and vulnerabilities.

41. Support efforts to increase housing and services for people experiencing homelessness across the region.

Priority Development Areas

- 42. Promote the growth of origins and destinations, with a focus on future housing and population growth, in areas with existing and planned urban infrastructure including transit and utilities.
- 43. Promote the growth of origins and destinations in areas with a proclivity toward multi-modal options like transit and active transportation, to reduce single occupant vehicle dependency and vehicle miles traveled.
- 44. Seek to realize scale economies, or a critical mass, of jobs and destinations in areas across the region which can support non-SOV options and shorter trip distances, combined trips, and reduced vehicle miles traveled.

Equitable Engagement and Decision-Making

- 45. Advance community-centered interventions, resources, and programming that serve the most disadvantaged communities and people in the region, like Priority Equity Communities, with strategies that can be implemented in the short-to-long-term.
- 46. Promote racial equity that is grounded in the recognition of the past and current harms of systemic racism and one that advances restorative justice.
- 47. Increase equitable, inclusive, and meaningful representation and participation of people of color and disadvantaged communities in processes.

ENVIRONMENT

Sustainable Development

- 48. Promote sustainable development and best practices that enhance resource conservation, reduce resource consumption, and promote resilience.
- 49. Implement the Forecasted Regional Development Pattern of Connect SoCal 2024, consisting of household and employment projections that have been reviewed and refined by jurisdictions and stakeholders, to advance this shared framework for regional growth management planning.
- 50. Support communities across the region to advance innovative sustainable development practices.
- 51. Recognize and support the diversity of communities across the region by promoting local place-making, planning, and development efforts that advance equity, mobility, resilience and sustainability.

Air Quality

- 52. Reduce hazardous air pollutants and greenhouse gas emissions and improve the air quality throughout the region through planning and implementation efforts.
- 53. Support investments that reduce hazardous air pollutants and greenhouse gas emissions.
- 54. Reduce the exposure and impacts of emissions and pollutants and promote local and regional efforts that improve the air quality for vulnerable populations, including but not limited to Priority Equity Communities and the AB 617 Communities*.

Clean Transportation

- 55. Accelerate the deployment of a zero-emission transportation system and use near-zero emission technology to offer short term benefits where zero emissions solutions are not yet feasible or commercially viable.
- 56. Promote equitable use of and access to clean transportation technologies* so that all may benefit from them.

- 57. Consider the full environmental life-cycle of clean transportation technologies including upstream production and end of life as an important part of meeting SCAG's objectives in economic development and recovery, resilience planning and achievement of equity.
- 58. Maintain a technology neutral approach in the study of, advancement of, and, where applicable, investment in clean transportation technology.

Natural and Agricultural Lands Preservation

- 59. Prioritize the climate mitigation, adaptation, resilience, and economic benefits of natural and agricultural lands in the region.
- 60. Support conservation of habitats that are prone to hazards exacerbated by climate change, such as wildfires and flooding.
- 61. Support regional conservation planning and collaboration across the region.
- 62. Encourage the protection and restoration of natural habitat and wildlife corridors.
- 63. Encourage conservation of agricultural lands to protect the regional and local food supply and agricultural economy.
- 64. Encourage policy development of the link between natural and agricultural conservation with public health.

Climate Resilience

- 65. Prioritize the most vulnerable populations and communities subject to climate hazards to help the people, places, and infrastructure that are most at risk for climate change impacts, recognizing that disadvantaged communities are often overburdened.
- 66. Support local and regional climate and hazard planning and implementation efforts.
- 67. Support nature-based solutions* to increase regional resilience of the natural and built environment.
- 68. Promote sustainable water use planning, practices and storage that improve regional water security and resilience in a drier environment.
- 69. Support an integrated planning approach to help local jurisdictions meet housing production needs in a drier environment.

ECONOMY

Goods Movement

- 70. Leverage and prioritize investments particularly where there are mutual co-benefits to both freight and passenger/commuter rail.
- 71. Prioritize community and environmental justice concerns together with economic needs and support workforce development opportunities particularly around deployment of zero-emission and clean technologies, and their supporting infrastructure.
- 72. Explore and advance the transition toward zero-emissions and clean technologies and other transformative technologies where viable.
- 73. Advance comprehensive systems-level planning of corridor/supply chain operational strategies, integrated with road and rail infrastructure, and inland port concepts.
- 74. Ensure continued, significant investment in a safe, secure, clean and efficient transportation system, including both highways and rail, to support the intermodal movement of goods across the region.

Broadband

75. Support ubiquitous regional broadband deployment and access, to provide the necessary infrastructure and capability for Smart Cities strategies and to ensure that the benefits of these strategies improve safety and are distributed equitably.

- 76. Develop networks that are efficient, scalable, resilient and sustainable, to support transportation systems management and operations services and "tele-everything" strategies that reduce vehicle miles traveled, optimize efficiency, and accommodate future growth of regional economies.
- 77. Encourage investments to provide access towards digital activities that support upwards educational, financial and economic growth.
- 78. Advocate for current, accurate data to identify opportunity zones and solutions to support the development of broadband services to community anchor institutions and local businesses.
- 79. Promote an atmosphere which allows for healthy competition and innovative solutions which are speed driven, while remaining technologically neutral.
- 80. Use a bottom-up approach to identify and support a community's broadband needs.

Universal Basic Mobility*

- 81. Encourage partnerships and policies to broaden safe and efficient access to a range of mobility services to improve connections to jobs, education, and basic services.
- 82. Promote increased payment credentials for disadvantaged community members and transition of cash users to digital payment technologies to address payment barriers.

Workforce Development

- 83. Foster a positive business climate by promoting regional collaboration in workforce and economic development between cities, counties, educational institutions, and employers.
- 84. Encourage inclusive workforce development that promotes upward economic mobility.
- 85. Support entrepreneurial growth with a focus on underrepresented communities.
- 86. Foster a resilient workforce that is poised to effectively respond to changing economic conditions (market dynamics, technological advances, and climate change).
- 87. Inform and facilitate data-driven decision-making about the region's workforce.

Tourism

- 88. Consult and collaborate with state, county, and local agencies within the region charged with promoting tourism and transportation.
- 89. Encourage the reduced use of cars by visitors to the region by working with state, county, and city agencies to highlight and increase access to alternative options, including transit, passenger rail, and active transportation.

REGIONAL PLANNING POLICY GLOSSARY

AB 617 Communities: In response to Assembly Bill (AB) 617, the California Air Resources Board (CARB) established the Community Air Protection Program. The Program's focus is to reduce exposure in communities most impacted by air pollution. CARB, community members, local air districts, and other stakeholders are working together to identify community concerns and air quality priorities and develop actions to measure and reduce air pollution and health impacts. AB 617 Communities are communities affected by a high cumulative exposure burden around the State that have been selected by CARB annually since 2018 to develop and implement community air monitoring plans, community emission reduction programs, or both in order to improve air quality in their community. As of 2022, 17 communities have been selected as the designated AB 617 communities where air pollution reduction actions are underway. For more information on the AB 617 communities, please visit https://www2.arb.ca.gov/capp-communities.

Clean Transportation Technologies: Zero- and near zero-emission vehicles, their supporting infrastructure, and other facilitating products that reduce environmental impacts over their full life cycle including upstream production and end of life.

Nature-based solutions: Actions that work with and enhance nature to help address societal challenges. This term describes a range of approaches that protect, sustainably manage, and restore nature to deliver multiple outcomes, including addressing climate change, improving public health, increasing equity, and protecting biodiversity¹

Priority Equity Communities: Census tracts in the SCAG region that have a greater concentration of populations that have been historically marginalized and are susceptible to inequitable outcomes based on several socioeconomic factors.

Technology Neutrality: A stance that does not give preference to a particular technology as long as it furthers the desired outcome of a zero-emission transportation system that meets or exceeds federal and state targets.

Transportation Equity Zones: Communities across the SCAG region most impacted by transportation-related inequities

Universal Basic Mobility: Programs that provide qualified residents subsidies for transit and other mobility services.



AGENDA ITEM 5

REPORT

Southern California Association of Governments

July 6, 2023

To: Community Economic & Human Development Committee (CEHD)

Energy & Environment Committee (EEC)

Transportation Committee (TC)

Regional Council (RC)

From: Karen Calderon, Senior Regional Planner

(213) 236-1983, calderon@scag.ca.gov

Subject: Connect SoCal 2024 Program Environmental Impact Report (State

Clearinghouse No.: 2022100337): Status Update on Additional Stakeholder Outreach and Preliminary Outline of Draft Contents

Kome Ajise

EXECUTIVE DIRECTOR'S

APPROVAL

RECOMMENDED ACTION FOR EEC, CEHD, TC, AND RC:

Receive and File

STRATEGIC PLAN:

This item supports the following Strategic Plan Goal 2: Advance Southern California's policy interests and planning priorities through regional, statewide, and national engagement and advocacy.

EXECUTIVE SUMMARY:

At the April 6, 2023 meeting SCAG staff provided the EEC with a status update on stakeholder outreach efforts and highlights of preliminary approaches to major components of the 2024 PEIR, including environmental setting, structure and environmental topics, analytical themes, mitigation approach, and alternatives analysis approach. This report provides the EEC with a status update on additional stakeholder outreach efforts since the April EEC meeting, a preliminary outline of draft contents, and a schedule of key milestones for the 2024 PEIR. Staff is seeking EEC's feedback on the draft contents and plans to continue to keep EEC members informed of the PEIR progress and schedule, such that a recommendation for approval to release the 2024 Draft PEIR can be made to the Regional Council (RC) currently planned in Fall 2023.

BACKGROUND:

As required by federal and state law, SCAG prepares a long-range Regional Transportation Plan/Sustainable Communities Strategy (RTP/SCS) every four years which provides a vision for integrating land use and transportation for increased mobility and more sustainable development. SCAG's next RTP/SCS, Connect SoCal 2024, will incorporate important updates of fundamental data, enhanced strategies and investments based on, and intended to strengthen, the last plan adopted by the SCAG Regional Council in 2020.





California Environmental Quality Act (CEQA), codified at Public Resource Code (PRC) Section 21000 et seq., and its implementing regulations, CEQA Guidelines, found at California Code Regulations Title 14, Chapter 3, Section 15000 et seq., require SCAG as the Lead Agency to evaluate the potential environmental impacts for any discretionary governmental action and disclose the evaluation in a CEQA document that is appropriate for the proposed governmental action (CEQA Guidelines Section 15002(b)). As Lead Agency, SCAG found a PEIR is the appropriate type of EIR for the proposed Connect SoCal 2024.

The PEIR will serve as a first-tier, programmatic document and provides a region-wide assessment of potential environmental impacts of the proposed Connect SoCal 2024, including direct and indirect impacts, growth-inducing impacts, and cumulative impacts. The PEIR must also evaluate alternatives to the proposed Connect SoCal 2024 and propose feasible mitigation measures.

Status Update on 2024 PEIR Stakeholder Outreach:

As previously reported at the April 2023 EEC meeting, the 2024 PEIR team (comprising SCAG staff and consultants) has complied with all applicable public and tribal outreach requirements, pursuant to CEQA and Assembly Bill (AB 52), for the 2024 Draft PEIR. In addition to the required outreach efforts, the PEIR team has—and will continue to—engage with stakeholders, including representatives of tribal governments, throughout the 2024 Draft PEIR development by providing periodic PEIR status updates and sharing the preliminary approaches to major components. Stakeholder outreach efforts for the 2024 Draft PEIR, to date, are presented in Table 1, below, and will continue to be updated as appropriate.





Table 1: 2024 Draft PEIR Stakeholder Outreach (as of mid-June 2023)

Date	Forum	Stakeholder	Topics Covered
		Representatives	
November 9,	2024 Draft PEIR NOP	Business; Environmental;	Connect SoCal 2024
2022	Scoping Meeting #1	Public Agencies; General	Project and 2024 PEIR
		Public	Overview
November 10,	2024 Draft PEIR NOP	Business; Environmental;	Connect SoCal 2024
2022	Scoping Meeting #2	Public Agencies; General	Project and 2024 PEIR
		Public	Overview
October 10,	Global & Land Use	Business	Release of the NOP
2022	Economic (GLUE)		
	Counsel		
October 31,	Aviation Technical	Aviation and Airports	Status Update on the
2022	Advisory Committee		PEIR Aviation Technical
			Report
January 4, 2023	Western Riverside	Public Agencies	Conservation
	County Regional		
	Conservation Authority		
	/ Riverside County		
	Transportation		
	Commission		
February 16,	Joint Sustainable &	Environmental; General	PEIR Overview & Status
2023	Resilient	Public	Update, Recap on NOP
	Communities/Natural &		Comments, and
	Farm Lands		Preliminary Approach
	Conservation		to Biological Resources
			Impact Analysis
March 8, 2023	South Coast Air Quality	Air Districts	PEIR Overview,
	Management District		Preliminary Technical
			Methodology for Air
			Quality and GHG
			Impacts Analyses
March 13, 2023	City of Riverside	Public Agencies	Transportation Impacts
			Analysis
March 14, 2023	Ventura County Air	Air Districts	PEIR Overview,
	Pollution Control		Preliminary Technical
	District		Methodology for Air
			Quality and GHG
			Impacts Analyses
March 16, 2023	Technical Working	Business; Environmental;	PEIR Status Update and





	Group	Public Agencies; General Public	Major Components		
April 3, 2023	GLUE Counsel	Business; General Public	PEIR Overview/Status Update		
	Stakeholder Outreach Efforts Since the April EEC Meeting				
April 27, 2023	Ventura County Air Pollution Control District	Air Districts	PEIR Overview, Preliminary Technical Methodology for Air Quality and GHG Impacts Analyses		
May 24, 2023	South Coast Air Quality Management District	Air Districts	PEIR Overview and Equity		
June 29, 2023 (confirmed)	South Coast Air Quality Management District	Air Districts	PEIR Overview and Equity		
July 2023 (confirmed)	Technical Working Group	Business; Environmental; Public Agencies; General Public	Preliminary Outline of Draft Contents		

Stakeholder engagement efforts throughout the development of the 2024 Draft PEIR will be ongoing through both existing venues and targeted meetings on specific PEIR topics, upon request.

Preliminary Outline of Draft Contents for the 2024 Draft PEIR:

Building upon the certified Final PEIR for Connect SoCal 2020 and the 2024 Draft PEIR presentations and discussions at various targeted stakeholder outreach meetings discussed above, SCAG staff has prepared the following preliminary outline of draft contents for the 2024 Draft PEIR. While staff continues to evaluate appropriate approaches and develop draft contents for the 2024 Draft PEIR analysis, which is ongoing at this time, staff's intent is to inform the EEC members of the PEIR team's current thinking to offer the opportunity to review, comment, and become familiar with the PEIR's preliminary contents such that a recommendation for approval to release the 2024 Draft PEIR document may be made to the RC in Fall 2023.

At the April 2023 EEC meeting, SCAG staff highlighted preliminary approaches to major components of the 2024 Draft PEIR, including environmental setting, structure and environmental topics, analytical themes, mitigation approach, and alternatives analysis approach. These approaches are reflected in the following preliminary outline of draft contents by chapters for the 2024 Draft PEIR. Key information of each chapter is summarized below. Appendices will be included as appropriate.



- Executive Summary: This will summarize key information presented in the PEIR, including a table depicting significant environmental impacts and proposed SCAG and potential project-level mitigation measures for each significant environmental impact discussed in Chapter 3.
- Chapter 1.0 Introduction: This chapter will provide background information on SCAG's roles and responsibilities. The introduction will summarize the results of the scoping process and describes the PEIR as programmatic environmental document. This chapter will also describe the CEQA process, emphasizing the early identification of stakeholders and engagement through the scoping process and beyond. Supplemental materials, including the Notice of Preparation (NOP) of a Draft PEIR and comments received on the NOP, will be attached, as appropriate, in appendices to the 2024 Draft PEIR document. Furthermore, the chapter will include relevant information on CEQA streamlining, the environmental review process, and an overview of the contents in Chapters 2.0 through 5.0 of the PEIR.
- Chapter 2.0 Project Description: This chapter will briefly summarize the Plan's location
 and vision, goals, regional planning policies, and implementation strategies and highlight
 refinements or enhancements since Connect SoCal 2020. This chapter will include Plan goals
 and objectives. Regional growth forecast projections and major Plan components that have
 the potential to result in adverse effects on the environment will also be summarized.
- Chapter 3.0 Environmental Setting, Impacts, and Mitigation Measures: For each of the 20 environmental topics identified in Appendix G of the CEQA Guidelines, the analysis will address Environmental Setting; Regulatory Framework; Thresholds of Significance; Methodology; Analysis of Direct, Indirect, and Cumulative Impacts; Mitigation Measures; and Level of Significance after Mitigation Measures. Each section will describe the regulatory framework with respect to current laws, regulations and recent CEQA case law, as well as the relevant Plan Policies and/or Implementation Strategies taken into consideration in evaluating the environmental effects of the Plan for that environmental topic. As required by the provisions of CEQA, determination of impacts will be based on a comparison of the Plan to existing conditions. Each section will identify its PEIR baseline and conduct a programmatic analysis of potential environmental impacts of the Plan for that topic.
- Chapter 4.0 Alternatives: This chapter will describe a reasonable range of feasible alternatives to the Plan, which would feasibly attain most of the Plan's objectives but would avoid or substantially lessen any of the significant effects of the Plan at a programmatic and region-wide level. It will include a qualitative comparison of the Plan to the No Project Alternative and the Intensified Land Use Alternative.
- Chapter 5.0 Other CEQA Considerations: This chapter will identify the significant unavoidable environmental effects, significant irreversible environmental effects, irreversible damage from environmental accidents, and growth inducing impacts of the Plan.
- **Chapter 6.0 Persons and Sources Consulted:** This chapter lists contributors to preparation of the PEIR and includes a list of sources consulted and used in preparing the PEIR.
- **Section 7.0 Glossary:** This chapter will include acronyms used in the PEIR.



Next Steps:

Key milestones for development of the Connect SoCal 2024 PEIR are listed in Table 3, below.

Table 3: Key Milestones for the Connect SoCal 2024 PEIR

Milestones	Dates (Expected)		
Release of 2024 Draft PEIR for Public Review and	Within 30 days after Draft Connect		
Comments	SoCal 2024 Release		
2024 Draft PEIR Public Review and Comment Period	At least 45 days after 2024 Draft		
Closes	PEIR Release		
Certification of the Final PEIR by the RC	April 2024		

Key milestones for EEC review of and action on the Connect SoCal 2024 PEIR are listed in Table 4, below.

Table 4: Key Milestones for EEC Review of and Action on the Connect SoCal 2024 PEIR

Milestones	Dates (Expected)	
EEC Review of Status Update on Stakeholder Outreach	April 6, 2023	
and Highlights of Preliminary Approaches to 2024 Draft		
PEIR Major Components		
EEC Review of Status Update on Additional Stakeholder	July 7, 2023 (this meeting)	
Outreach and Preliminary Outline of Draft Contents		
EEC Review of the Summary of Stakeholder Outreach,	Fall 2023	
Approaches to 2024 Draft PEIR Major Components, and		
Summary of Contents of the 2024 Draft PEIR, and		
Consideration to Recommend that RC Authorize Release		
of the 2024 Draft PEIR for Public Review and Comments		
(Action Item)		
EEC Review of the Summary of Public Comments on the	February 2024	
2024 Draft PEIR		
EEC Review of the Summary of Contents of the Proposed	March 2024	
2024 Final PEIR		
Consideration to Recommend that RC Certify the	April 2024	
Proposed 2024 Final PEIR (Action Item)		

Staff will continue to provide periodic status updates to the EEC at the next several EEC or Joint Committee meetings as development of the Connect SoCal 2024 PEIR progresses such that a recommendation for approval to release the 2024 Draft PEIR can be made to the RC currently planned in the fall 2023.





FISCAL IMPACT:

Work associated with this item is included in the current Fiscal Year 2022-2023 Overall Work Program (23-020.0161.04: Environmental Compliance, Coordination & Outreach).



AGENDA ITEM 6

REPORT

Southern California Association of Governments

July 6, 2023

To: Energy and Environment Committee (EEC)

EXECUTIVE DIRECTOR'S

APPROVAL

Kome Aprise

From: Ryan Wolfe, Manager for Sustainable and Resilient Development

(213) 630-1527, wolfe@scag.ca.gov

Subject: Connect SoCal 2024: Climate Resilience

RECOMMENDED ACTION:

Information Only - No Action Required

STRATEGIC PLAN:

This item supports the following Strategic Plan Goal 1: Produce innovative solutions that improve the quality of life for Southern Californians.

EXECUTIVE SUMMARY:

This fall, SCAG will release the draft of Connect SoCal 2024, SCAG's Regional Transportation Plan/Sustainable Communities Strategy (RTP/SCS). In June staff provided an update on the Connect SoCal 2024 Policy Development Framework, which includes a draft Vision, Goals, and Policies. These will be integrated into the Connect SoCal 2024 draft along with proposed implementation strategies. Climate resilience will be a cross-cutting issue in the draft. To help inform discussion for policymakers on the development of strategies that support climate resilience, SCAG has invited expert speakers on the topics of water resilience, sustainable development, nature-based solutions, and natural and agricultural resource preservation.

BACKGROUND:

Connect SoCal 2024, the 2024 Regional Transportation Plan/Sustainable Communities Strategy (RTP/SCS), is being developed with guidance from policymakers in anticipation of an April 2024 adoption date. With guidance from the Connect SoCal 2024 Subcommittees as well as the Joint Policy Committees and Regional Council, the Connect SoCal 2024 Policy Development Framework has been updated for further review by SCAG's Board.

To help inform discussion on the development of strategies to support climate resilience for communities and the environment in particular, SCAG has invited expert speakers from the World Resources Institute, Federal Emergency Management Agency (FEMA) District #9, and the Metropolitan Water District (MWD) to present on water resilience, nature-based solutions, and the benefits of conserving and restoring the region's natural and agricultural resources. Connect SoCal



2024's draft Goals relating to communities and the environment will be presented to Regional Council in July 2024, and are included here:

Communities: Develop, connect, and sustain communities that are livable and thriving.

- Reinforce vibrant, human-centered communities in urban, suburban, and rural settings to increase mobility options and reduce travel distances.
- Produce and preserve a diversity of housing types to improve affordability, accessibility, and choices for all.
- Foster inclusive communities free from barriers that restrict access to opportunity, and actively seek to reduce racial and economic disparities.

Environment: Create a healthy region for the people of today and tomorrow.

- Develop communities that are resilient and can mitigate, adapt to, and respond to chronic and acute stressors and disruptions, such as climate change.
- Integrate the region's development pattern and transportation network to improve air quality, reduce greenhouse gas emissions, and enable more sustainable use of energy and water.
- Conserve and restore the region's natural and agricultural resources.

FISCAL IMPACT:

Work for this effort is funded in SCAG's Fiscal Year 2022-2023 Overall Work Program (OWP) under project 065-4092.01 (Adaptation Analysis).



AGENDA ITEM 7

REPORT

Southern California Association of Governments

July 6, 2023

To: Energy & Environment Committee (EEC)

Regional Council (RC)

From: Ryan Wolfe, Manager for Sustainable and Resilient Development

(213) 630-1527, wolfe@scag.ca.gov

Subject: Climate Action Resolution Quarterly Update

EXECUTIVE DIRECTOR'S APPROVAL

Kome Ajise

RECOMMENDED ACTION FOR EEC:

Information Only – No Action Required

RECOMMENDED ACTION FOR RC:

Receive and File

STRATEGIC PLAN:

This item supports the following Strategic Plan Goal 1: Produce innovative solutions that improve the quality of life for Southern Californians.

EXECUTIVE SUMMARY:

On January 7, 2021, the Regional Council (RC) adopted the Climate Change Action Resolution (Resolution 21-628-1) affirming a climate change crisis in Southern California and called on SCAG and other local and regional partners to join together to reduce greenhouse gas (GHG) emissions, improve regional resilience, and reduce hazards from a changing climate (the "Resolution"). The RC's action aims to promote climate adaptation, mitigation and resilience in support of the 197 jurisdictions in Southern California and the 19 million residents who call the SCAG region home. This report provides an update on the agency's progress in implementing the Resolution since the last quarterly update in January 2023.

BACKGROUND:

Since the adoption of Resolution 21-628-1 on January 7, 2021, SCAG has pursued a number of activities to reduce hazards from climate change and strengthen the resilience of the SCAG region. These actions emphasize adaptation to emerging climate-related hazards, conservation of natural lands and essential resources, mitigation of GHG emissions to reduce the impacts to the region from a changing climate, and the need to strengthen partnerships amongst local governments. Furthermore, Resolution 21-628-1 advances several goals, policies, and key connections from Connect SoCal 2020 and will help support development of Connect SoCal 2024.



Over the last two years, SCAG has been working to:

- Develop a regional resilience framework to help the region plan and prepare for a changing climate and other potential near- and long-term disruptions to Southern California;
- Initiate a **regional climate planning network** that will provide technical assistance for local climate adaptation and mitigation initiatives;
- Provide resource support and technical assistance for local jurisdictions to integrate climate planning in their local planning activities;
- Initiate a **Regional Advanced Mitigation Program (RAMP)** as described in the Connect SoCal Program Environmental Impact Report (PEIR);
- Develop a work plan to advance **the Accelerated Electrification strategy** envisioned in Connect SoCal;
- Evaluate the economic and job creation benefits of climate adaptation and mitigation practices for inclusion in regional planning efforts; and
- Develop climate adaptation and mitigation analysis and strategies for the 2024 Regional Transportation Plan and Sustainable Communities Strategy (RTP/SCS).

SCAG continues to develop programs and outreach strategies to support near-term adaptation to address regionally significant climate vulnerabilities and long-term regional resilience planning.

Regional Resilience Framework

In June 2022, SCAG kicked off the Regional Resilience Framework project to explore the potential degree of disruption to the region that could result from land-based, atmospheric, public health and geologic natural hazards. Since the last update in January, the project has completed initial outreach and engagement with local partners, including a selection of community-based organizations and one tribal nation, and is in the early stages of the scenario planning phase. Engagement with local and community partners informs how resilience is approached and defined at the local or community level and carries into the development of multiple planning scenarios for the SCAG region. Through collaboration with jurisdictions, subregional and regional partners, the scenario planning process will evaluate how the region could fare in the face of various shocks and stressors under current and potentially extreme conditions in the future (e.g. ongoing perpetual drought through 2035). Initial findings from the scenario planning exercise will inform resilience policies and strategies in future Connect SoCal efforts.

Regional Climate Planning Network

Since the adoption of Resolution 21-628-1, SCAG continues to engage with and learn from existing climate networks, such as the Los Angeles Regional Collaborative (LARC), Central Coast Climate Collaborative (4C), Inland Southern California Climate Collaborative (ISC3), and other climate planning networks across the Southern California region. Through participation in various climate planning networks across both Southern California and statewide, SCAG continues to share grant





information, provide support for grant applications from regional entities, offer technical assistance and data for shareholders, and research best practices and strategies to encourage a coordinated regional approach to climate planning.

SCAG recently hosted regional stakeholders at the joint meeting of the Sustainable & Resilient Communities and Natural & Farm Lands Conservation Regional Planning Working Groups on February 16, 2023. During this session, SCAG staff provided updates and sought feedback on potential approaches for Connect SoCal 2024 and its corresponding PEIR, the Regional Resilience Framework, recommendations from the Resilience & Conservation Special Subcommittee, next steps for the SoCal Greenprint Technical Advisory Committee, as well as upcoming grant opportunities at the state and federal levels. This regular session functions as a forum for SCAG staff to engage local jurisdictions, county transportation commissions, partner agencies, community-based organizations, for-profit entities, and universities in the development and implementation of plans and policies to advance the region's mobility, economy, and sustainability.

Regional Advance Mitigation Planning (RAMP)

As the conservation and management of natural and farm lands serves as an important strategy to mitigate climate change-inducing GHG emissions and support resource resilience through groundwater recharge, the Regional Council approved SCAG's Regional Advance Mitigation Policy Framework (RAMP) in February, 2023. This action further defines SCAG's efforts to establish a new Regional Advanced Mitigation Program (RAMP) initiative to preserve habitat, consistent with Connect SoCal 2020 and its corresponding PEIR. Overall, SCAG's RAMP effort can supplement regional conservation and mitigation banks to offset impacts of transportation and other development projects. This action directs the creation of the Greenprint Technical Advisory Committee (TAC) to ensure the future SoCal Greenprint tool is aligned with policy objectives identified in the framework. Recruitment for the TAC began in March, with letters to agencies and organizations asking for nominations, as well as outreach to SCAG's advisory groups to help spread the word. The TAC will convene in summer 2023 and will advise staff on the development of SoCal Greenprint — a tool to help stakeholders make early and informed decisions about infrastructure, growth and conservation, and to mitigate the environmental impacts of Connect SoCal 2020, the Regional Transportation Plan/Sustainable Communities Strategy.

Accelerated Electrification

Looking further into opportunities for climate mitigation, staff have been working to advance the Accelerated Electrification strategy adopted in Connect SoCal 2020 to provide a holistic and coordinated approach to decarbonizing or electrifying passenger vehicles, transit, and goods movement vehicles and exceed benefits achieved through state mandates alone. Within the first year subsequent to the adoption of Resolution 21-628-1, staff developed an Accelerated Electrification Key Connection Workplan in April 2021. Within the second year of Resolution 21-628-1, SCAG has continued to explore electric vehicle charging station best practices and held listening



sessions with local jurisdictions to address barriers and opportunities for electric vehicle charging infrastructure.

In February 2023, SCAG completed a regionwide electric vehicle site suitability analysis and identified potential locations for electric vehicle charging station sites. The results of this analysis will be used to update the Plug-in Electric Vehicle (PEV) Atlas, an online tool where cities and developers across the region can look to see the scored potential for a site to host EV charging stations. SCAG also hosts an active Clean Cities Coalition, which leverages Department of Energy (DOE) resources to provide technical assistance and outreach about clean technology across the region. In January 2023, SCAG initiated a study to create a regional roadmap for zero emission medium and heavy-duty trucking in the region and this is expected to be an 18-month effort. SCAG continues to provide technical assistance and information about zero emission transportation throughout the region to support the vision for zero emission transportation that was adopted in Connect SoCal 2020.

Inclusive Economic Recovery Strategy (IERS)

With support from Senator Susan Rubio, SCAG was awarded \$3.5 million in one-time grant funding through AB 129 ("Inclusive Economic Growth Grant"). The funding is to implement several core recommendations developed in the Inclusive Economic Recovery Strategy (IERS), which was adopted by the Regional Council (RC) on July 1, 2021. The grant funding is being implemented through an agreement with the California Workforce Development Board and the period of performance is 2022-2024. This project has five study areas and deliverables: (1) Supporting expansion of the number of, and access to, middle wage jobs, (2) strengthening supply chains and access to contracting opportunities for small, minority- and woman-owned businesses, (3) developing recommendations for expanding construction apprenticeships and training, (4) providing regional economic data, and (5) addressing human capital needs. In April 2022, SCAG kicked-off work on the Inclusive Economic Growth Grant with project development underway. Staff expects to complete this work in 2024.

Staff continues to monitor progress of the statewide Community Economic Resiliency Funding program (CERF). The CERF program has awarded subregional collaboratives \$5 million in planning grants to develop a comprehensive roadmap, including pilot projects and programs, that will support the transition away from a fossil-fuel based economy to a green economy, and supporting high road jobs in that process.

Resilience & Conservation Special Subcommittee for Connect SoCal 2024

Three special Regional Council subcommittees were created to dive deeper into key issues areas for Connect SoCal 2024: Next Generation Infrastructure, Resilience and Conservation, and Racial Equity and Regional Planning. Each subcommittee met 4-5 times between September 2022 and February 2023 to identify recommendations that will inform how these emerging issues are addressed in



Connect SoCal 2024. These meetings featured subject matter expert presentations and guest panelists to share insights on the relative topic areas, followed by robust discussions amongst the subcommittee members. Led by Hon. Kathleen Kelly and Vice-Chair Hon. Margaret Clark, the goal of the Resilience & Conservation Special Subcommittee was to advance the direction set in the SCAG Regional Council Resolution on Climate Change Action (No. 21-628-1) and Water Action (No. 22-647-3) to consider opportunities for enhanced resilience and resource conservation, and develop recommendations on how Connect SoCal can support our communities in adapting to changing conditions or mitigating risks to become more resilient.

As presented at the March 2, 2023 Special Joint Meeting of SCAG's Policy Committees, the Subcommittee recommended the following considerations for the development of Connect SoCal 2024:

- Define Resilience: The capacity of the SCAG region's built, social, economic and natural systems to anticipate and effectively respond to changing conditions, acute shocks, and chronic stressors by creating multiple opportunities for a sustainable, thriving and equitable future;
- Prioritize the most vulnerable populations and communities subject to climate hazards:
 Help the people, places, and infrastructure that are most at risk for climate change impacts,
 recognizing that disadvantaged communities are often overburdened;
- Build strong partnerships: Coordinate across multiple sectors, scales, and stakeholders to
 ensure all people have access to the fundamental physical, health, and social benefits of our
 natural and built systems;
- Apply ecosystem-based approaches: Incorporate ecosystem resilience, protection of ecosystem services, and sustainable resource management; and,
- Maximize mutual benefits: Support resilience and conservation initiatives across built, social, economic, and natural systems, such as disaster preparedness, to ensure synergies across systems and reduce/avoid impacts of maladaptation.

With this direction, SCAG staff are developing policies and implementation strategies to address climate adaptation and mitigation, which will be further considered by the Energy & Environment Policy Committee and Regional Council for inclusion in Connect SoCal 2024 later this calendar year.

FISCAL IMPACT:

Work for this effort is funded in SCAG's Fiscal Year 2022-2023 Overall Work Program (OWP) under project 065-4092.01 (Adaptation Analysis) and 290.4919.01 (Regional Advanced Mitigation Program Development.

ATTACHMENT(S):

1. Jul23 Climate Action Resolution Quarterly Update

SCAG Climate Action Resolution

Quarterly Update

Ryan Wolfe SCAG Department of Sustainable & Resilient Development July 6, 2023

www.scag.ca.gov



Climate Change Impacts in the SCAG Region







Sea Level Rise/Coastal Flooding and Erosion



Severe Storms/Wind



Inland Flooding



Drought



Wildfire



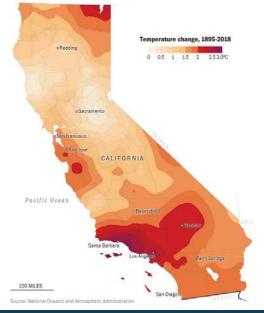
Air Quality and Vector Borne Diseases



Landslides



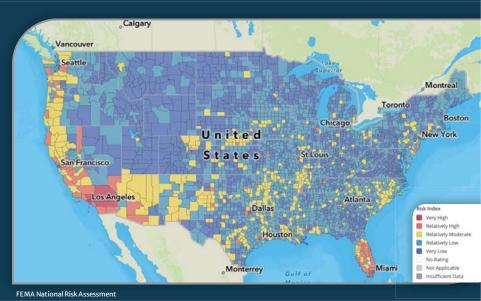
Pests and Ecological Hazards





Southern California Vulnerability to Climate Change

- Southern California one of the most vulnerable areas nationwide
- Los Angeles County most at-risk
- Riverside County and San Bernardino County amongst 10 most atrisk



Climate Change Action Resolution

- Regional Resilience Framework
- Climate Planning Network
- Regional Advanced Mitigation Program (RAMP)
- Accelerated Electrification
- Inclusive Economic Recovery Strategy
- Connect SoCal 2024 Climate Strategies
- · Partnership Potential



Regional Resilience Framework: Resilience Landscape Analysis



Connect SoCal Commitments

- Define "resilience"
- Understand the impacts of disruptions
- Conduct meaningful outreach & engagement
- Identify resilience strategies
- Conduct scenario planning
- Support implementation of Connect SoCal strategies



Scenario Planning Process

Initiating November 2023

Climate Planning Network: MyGBCE 2023





SCAG sponsored the U.S. Green Building Council's My Green Building Conference & Expo – MyGBCE 2023

MyGBCE 2023

May 18th, 2023



SOUTHERN CALIFORNIA CLIMATE ADAPTATION PLANNING GUIDE







Extreme heat and urban greening


July 18th, 2023



Regional Advanced Mitigation Program

Goal: Expedite project delivery and achieve meaningful conservation outcomes

 Regional Advanced Mitigation Policy Framework and White Paper adopted February 2, 2023



Attachment: PowerPoint Presentation - Jul23_Climate_Action_Resolution_Quarterly_Update (Climate Action Resolution Quarterly Update)

SoCal Greenprint Process Ongoing



- Greenprint TAC established to inform data and tool development
 - Regional representation
 - Convenes in summer 2023
- Recommendations to Regional Council in fall 2023
- Pending approval, Greenprint development will commence

Accelerated Electrification

Clean Transportation Technology Policy:

- 1. Improve air quality
- 2. Lower the health risks to all residents in the region
- 3. Reduce GHG emissions to meet federal, state, regional targets
- 4. Promote economic development, resilience, and equity





Accelerated Electrification


SCAC

January 2023

SCAG initiated study to create a regional roadmap for zero emission medium and heavy-duty trucking in the region, with ongoing effort expected to take 18 months.

February 2023

Regionwide electric vehicle site suitability analysis conducted resulting in updated Plug-in Electric Vehicle (PEV) Atlas, published in May.



Inclusive Economic Recovery Strategy (IERS)

- \$3.5 million from AB 129 Inclusive Economic Growth Grant
- To implement IERS recommendations relating to equity, economic development, climate readiness, and inclusivity
- Workplan development underway
- Expected work program completion in 2024



1

Inclusive Economic Recovery Strategy (IERS)

SCAG

Community Economic Resilience Fund (CERF)

- State-administered fund for COVID-19 economic recovery
- Aims to diversify local economies and create sustainable industries with accessible jobs
- In SCAG region, five subregional collaboratives awarded \$5 M in planning grants







Resilience & Conservation Special Subcommittee



R&SC Subcommittee Recommendations for Connect SoCal 2024:

- Define Resilience
- Prioritize the most vulnerable populations and communities subject to climate hazards
- Build strong partnerships
- Apply ecosystem-based approaches
- Maximize mutual benefits

1

Thank You!

Questions?

Ryan Wolfe wolfe@scag.ca.gov 760-707-7019 www.scag.ca.gov





AGENDA ITEM 8

REPORT

Southern California Association of Governments

July 6, 2023

EXECUTIVE DIRECTOR'S

To: Community Economic & Human Development Committee (CEHD)

Energy & Environment Committee (EEC)

Transportation Committee (TC)

From: Camille Guiriba, Senior Regional Planner

(213) 236-1809, guiriba@scag.ca.gov

Subject: Connect SoCal 2024: Outreach Update

APPROVAL

Kome Aprise

RECOMMENDED ACTION FOR CEHD, EEC, AND TC:

Information Only - No Action Required

STRATEGIC PLAN:

This item supports the following Strategic Plan Goal 2: Advance Southern California's policy interests and planning priorities through regional, statewide, and national engagement and advocacy.

EXECUTIVE SUMMARY:

This spring, SCAG conducted outreach for Connect SoCal 2024, SCAG's Regional Transportation Plan/Sustainable Communities Strategy (RTP/SCS). This staff report provides a summary of outreach activities and findings. Through the outreach effort, SCAG gathered input from more than 3,600 residents across the region by conducting 20 in-person workshops and seven virtual workshops, hosting 20 pop-up and street team engagements, and partnering with 15 community-based organizations. SCAG also employed a robust digital and traditional advertising campaign which directed residents to the workshops and pop-up events, and to take the survey online. Among the common themes in the feedback collected were concerns related to housing affordability, transportation safety, climate change and economic opportunities. Staff is actively preparing the draft plan to be released this fall and will be incorporating the feedback collected through outreach to incorporate into the draft plan's vision, goals, policies, and strategies.

BACKGROUND:

As required by federal and state law, SCAG prepares a long-range Regional Transportation Plan/Sustainable Communities Strategy (RTP/SCS) every four years, which provides a vision for integrating land use and transportation for increased mobility and more sustainable development. SCAG's next RTP/SCS, Connect SoCal 2024, will incorporate important updates of fundamental data, enhanced strategies and investments based on, and intended to strengthen, the plan adopted by the SCAG Regional Council in 2020.



California Senate Bill 375 (Steinberg, Chapter 728, 2008 Statutes) requires SCAG and other metropolitan planning organizations to engage the region in the development process of the SCS through a series of workshops and public hearings. The plan development process is an opportunity to encourage the active participation of a broad range of stakeholder groups throughout the region. Workshops are intended to provide the public with the information and tools necessary to provide a clear understanding of the issues and policy choices. Effective engagement ensures that SCAG members can make informed decisions on regional policy through Connect SoCal 2024, along with the specific projects and plans it embodies.

On April 7, 2022, SCAG's Regional Council adopted an updated Public Participation Plan (PPP) designed to make information clear, concise and current, with methods that can adapt to evolving technologies and best practices. The PPP provides a baseline of policies and standards for outreach and engagement activities to ensure that SCAG's approach is effective and inclusive. Guided by the principles of the PPP, SCAG conducted the initial round of outreach for Connect SoCal 2024 in Spring 2023.

OUTREACH UPDATE:

This memo summarizes activities and findings from Connect SoCal 2024 outreach during Spring 2023. Through the outreach activities, participants engaged with issues related to the Connect SoCal 2024 goal areas (Mobility, Economy, Community, and Environment) with additional focus on the special topics of Equity and Resilience.

Staff gathered input from residents primarily via a survey which providing contextual and educational information. Residents were directed to the Connect SoCal 2024 survey through four primary engagement methods:

- Public Workshops (in-person and remote)
- Pop-Up and Street Team Engagements
- Digital and traditional advertising
- The Connect SoCal Community Partnership Program

Survey

The survey focused on nine questions asking participants for their thoughts on regional challenges, their vision for the future of the region, travel mode perceptions and preferences, transportation and land use improvements, community resilience, and regional equity issues. Demographic questions were also included to further understand the diversity of respondents. The survey was available online in English, Spanish, Chinese, Korean, and Vietnamese and paper versions of the survey were also collected through Pop-Ups and Community Partner activities.

Public Workshops



Public workshops included informal presentations on issues related to the Connect SoCal goal areas and additional special topics. At each in-person workshop, seven automated slideshow presentations appeared on large format screens, placed throughout the meeting space. Presentations were paired with interactive activities to allow participants to answer questions, write comments or indicate preferences. The virtual meetings comprised of the same presentations and interactive exercises as the in-person meetings adapted for the virtual environment.

Pop-Up and Street Team Engagements

Through pop-up and street team engagements, staff went into the community to educate members of the public about issues related to Connect SoCal 2024 and the plan process, while gathering meaningful input from a diverse range of audiences and locations. Locations included farmers markets, transit stations, community events, festivals/fairs, and other public spaces. Pop-up and Street Team locations were specifically chosen to fill in geographic gaps where workshops were not being offered. The purpose of these engagements was to reach a broader audience by connecting with community members that may not attend the conventional public workshops.

The pop ups involved eye-catching, colorful displays to attract members of the community to the table. To gather input from the public, staff encouraged passersby to take the survey on available hand-held devices or their personal mobile device. Paper surveys were also made available in English, Spanish, Chinese, Korean, and Vietnamese. Staff also distributed cards with a QR code to the survey for those who did not have time to stop to take it so that they could take the survey at their convenience. Pop-Up participants could also provide comments by talking with staff or writing them down. Street team staff used a similar approach during less formal events without tabling materials.

Digital and Traditional Advertising

SCAG also used paid advertising to provide information about the plan via an animated explainer video and SCAG's website, directing residents to the workshops and pop-up events, and to take the survey online. The purpose of the media activity was to meet people where they are and allow them to engage and provide input at a level workable for them, without necessarily attending an inperson or scheduled event.

Digital ads ran in English, Spanish, Vietnamese, Chinese and Korean with the video, website and survey link. Most of the advertising budget was spent on targeting residents in zip codes across the SCAG region within CalEnviroscreen designated Disadvantaged Communities¹. The remaining budget was used later in the outreach phase to target residents in zip codes there were few survey respondents. All in all, the online ads were seen over 7.5 million times.

¹ https://oehha.ca.gov/calenviroscreen/sb535



Finally, there was also an extensive traditional media campaign across the region to encourage input in person or online, which were seen or heard nearly 42 million times:

- More than 100 transit shelter ads in Los Angeles, Orange, and Riverside Counties.
- Fifteen (15) billboards in Riverside, San Bernardino, Ventura and Imperial Counties.
- Ads in ten (10) print newspaper outlets for Black audiences and in-language preferred speakers of Spanish, Chinese, Korean and Vietnamese.
- Radio ads during local traffic/weather reports in all counties except Imperial and Ventura Counties.

In addition, SCAG used its own social media platforms to promote public input via the survey, workshops and pop-up events. In total, organic social media posts earned nearly 11,400 impressions. Staff also utilized email communications to promote the input opportunities to more than 19,000 contacts that include a broad range of SCAG region stakeholders. The email outreach included a series of emails as well as weekly, monthly and quarterly newsletters. In total 73,225 emails were sent across 14 emails which generated approximately 28,613 opens (39%) and 1,898 clicks (2.6%).

Community Partnership Program

In alignment with SCAG's Racial Equity Early Action Plan, the Connect SoCal Community Partnership Program is a continuation of SCAG's commitment to fostering partnerships with community-based organizations (CBOs), receiving direct feedback from historically underrepresented populations, and moving toward meaningful community participation in planning processes. SCAG worked with 15 Community Partners with a demonstrated history of engaging target populations and geographies across the six-county region. Target populations included: (1) children and youth, (2) individuals with access and functional needs, (3) low-income communities of color, (4) older adults or retired persons, (5) populations with limited English proficiency, and (6) women and female-headed households. Community Partners conducted a variety of engagement activities to increase participation and solicit feedback from residents on Connect SoCal topics.

RESULTS AND FINDINGS:

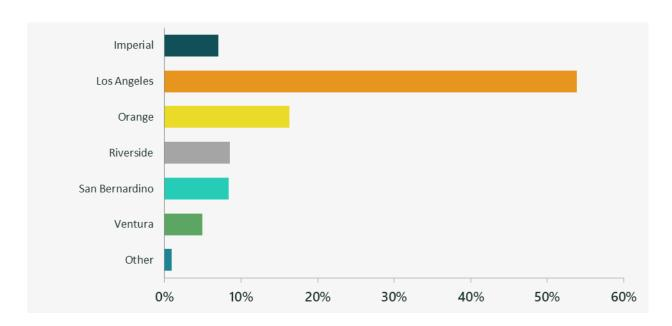
Survey Findings

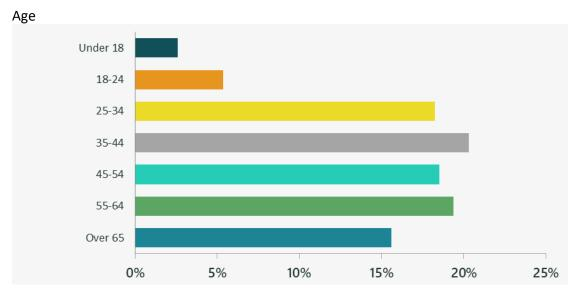
SCAG received a total of 3,683 completed surveys from across the region. About 9 out of 10 survey respondents answered the optional demographic questions. The following charts summarize respondent demographics by county, age, race/origin, and income.

County

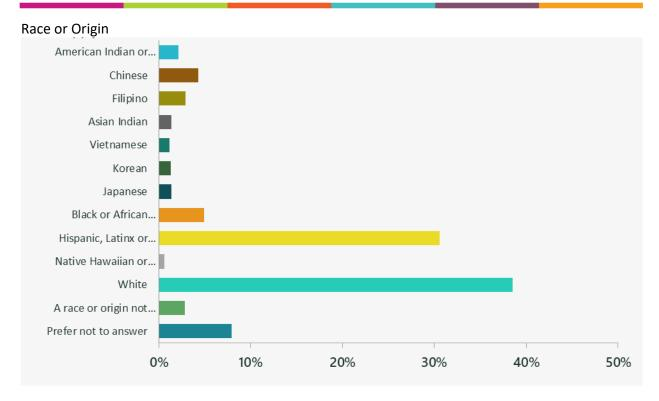
A majority of the respondents who indicated their location reside in the Los Angeles County (53.86%), followed by Orange County (16.33%). About 1% of the respondents indicated they do not live within the SCAG region.

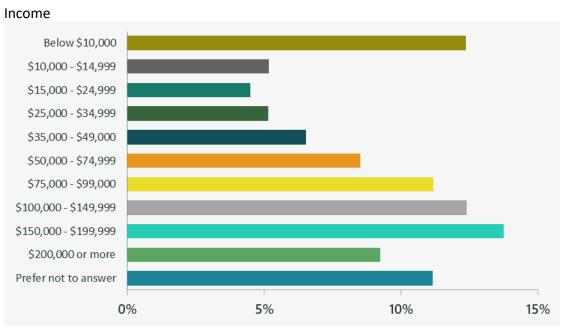












Below are highlights from a selection of the survey results.



- Of the choices provided for question regarding regional challenges, the top three chosen by those who responded were:
 - Shortage of affordable and diverse housing options (51%)
 - Limited reliable travel options besides driving to everyday destinations (e.g., work, school/childcare, grocery stores, etc.) (37%)
 - Climate change impacts (e.g., extreme heat, drought, heavy storms, etc.) (33%)
- For the question regarding the *vision for our region in 2050*, the top three chosen answers were:
 - Healthy for all people to live in (53%)
 - o Prosperous, with economic opportunity for all residents (46%)
 - Safe for all modes of travel (39%)
- The top three *transit improvements* chosen by respondents were:
 - More comfortable routes for walking, biking or rolling (55%)
 - More access to reliable, frequent and fast transit options (52%)
 - Improved street safety (49%).
- The top three land use & development priorities chosen by respondents were:
 - Housing that is affordable to people of all income levels (70%)
 - More parks and open space (60%)
 - More sustainable designs to conserve water and energy in residential and public spaces (49%).
- In regard to **resilience**, the majority of respondents indicated each shock and stressor listed to be very important, followed by important, in order for communities to be resilient. This speaks to the concern of many major events that have impacted or will impact communities (e.g., pandemic, utility disruptions, extreme weather events, natural disasters, etc.)
- The top three *transportation-related equity priorities* were:
 - Fast, frequent and reliable transit and transportation options (63%)
 - Safe streets for bicyclists and pedestrians (60%)
 - Access to everyday destinations (56%).
- The top *regional equity priorities* identified by survey respondents were:
 - Housing affordability (67%)
 - Air quality (40%)
 - o Economic opportunities (33.3%) and clean water (33.1%) were close.

A complete summary of survey results is attached to this staff report.

Workshops Findings

To ensure that SB 375 requirements were met, four in-person workshops were held in Los Angeles and Orange Counties, with three held in each of the SCAG Region's counties - Imperial, Riverside, San Bernardino and Ventura. In all, SCAG hosted 20 in-person and seven virtual workshops with combined attendance of 227 people and nearly 2,500 comments collected.



The following tables summarize the most comment responses that SCAG received on the interactive poster boards that were presented alongside related content and background material. The workshop comments parallel many similar concerns identified through the survey such as housing affordability, transit reliability and frequency, and safety on streets.

What challenges do you face today?

Housing affordabili	ty
---------------------	----

Climate change impacts like sea level rise and wildfires

Traffic congestion and long commutes

Not safe to walk or bike

Homelessness

How might we make the future better?

More affordable housing

More community involvement and leadership in decision making

Better transit with additional routes and more frequent, reliable service

Make it safer to walk and bike, both through infrastructure and education

Improved land use such as more mixed use, jobs/housing balance and integration with transportation

How can we make the region more equitable?

More affordable housing, especially for very low income

Access to education and job training

More inclusive public meetings, at accessible locations and times

More community spaces like parks and indoor playgrounds

Reduce car dependence by providing alternatives like free, reliable transit



Additional Criteria that SCAG should consider for equity analysis²:

Environmentally	burdened,	like	disadvantaged
communities			
Farm Workers			
LGBTQ+ community	/		
Low and middle income			
Indigenous and Native people			
Youth coming out of foster care			
Homeless			
Veterans			

How can we make our region more resilient?

Better emergency preparedness including floods, fires, earthquakes but also pandemics and climate change

Stronger economy, with support for small businesses and high paying jobs

More educational opportunities, including higher education and vocational training

More housing, especially near jobs

More options for travelling without a car, such as walking, biking, transit

What Economic Challenges do you see in the future?

High housing costs and lack of affordable housing

Persistent income inequality and lack of high paying jobs

Artificial intelligence, robotics and automation displacing workers

High education costs and lack of training as barrier to a skilled work force

How can we ensure that benefits of the growing economy are accessible to all?

Quality education for children and adults
Improve community leadership in problem solving
Housing for all and ability to live close to work

Packet Pg. 70

² This is in addition to the current equity analysis criteria: low income households, people of color, vulnerable ages, people with disabilities, people with limited English proficiency, limited vehicle and transit access, people without a high school diploma, single parent households and housing cost burdened households.



Please find a more detailed summary about the Public Workshops attached.

Pop-Up and Street Team Findings

There were a total of 20 pop-up and street team engagements with more than 2,000 interactions with members of the public. While these engagements were primarily focused on directing people to the survey, outreach staff collected over 100 comments through the impromptu interactions. The most frequent comments received were related to a 1) more open space/community gardens, 2) street cleanliness and 3) water management/cleanliness.

Community Partnership Findings

From mid-April to late May 2023, Community Partners held 19 Connect SoCal presentations at existing meetings or events and organized 11 stand-alone Connect SoCal convenings using multilingual presentation materials and feedback collection templates. Community Partners also conducted in-person outreach and used their own mailing lists, website and social media accounts to drive attendance to SCAG's existing workshops and encourage survey participation. In addition, Community Partners from across the region collected more than 500 paper survey responses.

Overall, community members who provided feedback through partner organizations agreed with the general direction and intent proposed in each Connect SoCal topic but offered nuanced viewpoints, priorities, and concerns based on their experiences. Many communities raised transportation safety and accessibility, housing quality and affordability, environmental health, and high-quality job creation and small business retention as key priorities for Connect SoCal 2024.

Below are the key takeaways that emerged from the Community Partnership Program are summarized below:

- Limited transportation options and the housing affordability crisis are affecting quality of life issues across the region, particularly in historically disinvested areas.
- Improvements in infrastructure and amenities should be coupled with direct benefits and protections for residents and small businesses at risk of displacement.
- While community members appreciated the opportunity to provide feedback on Connect SoCal, many desired continued engagement with community partners on plan implementation including updates on strategies and performance metrics.

Attached is a memo summarizing the Community Partnership Program and findings in more detail.

NEXT STEPS:

Staff is actively preparing the draft plan to be released this fall and will be incorporating the feedback collected through outreach into the draft Connect SoCal 2024 vision, goals, policies, and strategies.





FISCAL IMPACT:

Work associated with this item is included in the FY 22-23 Overall Work Program (310.4874.01: Connect SoCal Development).

ATTACHMENT(S):

- 1. Connect SoCal 2024 Community Partner Memo
- 2. Connect SoCal 2024 Survey Summary
- 3. Connect SoCal 2024 Workshops Summary
- 4. PowerPoint Presentation Connect-SoCal-2024_Outreach_Update_July-2023



SCAG Connect SoCal 2024 Community Partner Program

Feedback Summary Memo

I. INTRODUCTION

As part of the Connect SoCal 2024 development process, the Southern California Association of Governments (SCAG) implemented its second round of the Connect SoCal Community Partners Program to engage diverse communities across Southern California. The Community Partnership Program outreach focused on the core Connect SoCal topic areas – mobility, communities, economy, environment, and equity and resilience – with the intent of capturing key priorities from populations that have historically been underrepresented in formal planning processes.

On behalf of SCAG, Estolano Advisors initiated the Community Partners Program in early February 2023 through an open solicitation process that was shared with SCAG's non-profit and community-based organization contact lists. Drawing from previous grassroots outreach processes and best practices cited in the 2022 Public Participation Plan, SCAG and Estolano Advisors contracted with 15 community-based organizations (Community Partners) with a demonstrated history of engaging target populations and geographies across the six-county region. Target populations included: (1) children and youth, (2) individuals with access and functional needs, (3) low-income communities of color, (4) older adults or retired persons, (5) populations with limited English proficiency, and (6) women and female-headed households. Geographically, Community Partners represented constituents from Torrance to Imperial and Ventura to Southern Orange County. While the mission and work of each organization is varied, they shared a common commitment to creating a more equitable, resilient, accessible, and affordable Southern California. A short summary of the mission and outreach activities conducted by each organization is provided in Section IV of this report.

In alignment with SCAG's <u>Racial Equity Early Action Plan</u>, the Connect SoCal Community Partnership Program is a continuation of SCAG's commitment to fostering partnerships with community-based organizations, receiving direct feedback from historically underrepresented populations, and moving towards community ownership of planning processes. This partnership model acknowledges the contributions of grassroots organizations that regularly engage residents who are often subject to negative outcomes from existing land use patterns and transportation policies. This report outlines key priorities and local challenges raised by these communities for SCAG's consideration as the Connect SoCal 2024 goals and strategies are developed.

EstolanoAdvisors.com Page 1 of 20

II. KEY TAKEAWAYS

Community Partners conducted a variety of engagement activities to increase participation and solicit feedback from residents on Connect SoCal topics. From mid-April to late May 2023, Community Partners held nineteen (19) Connect SoCal presentations at existing meetings or events and organized eleven (11) stand-alone Connect SoCal convenings using multilingual presentation materials and feedback collection templates co-developed by SCAG, Peacock Sinning, and Estolano Advisors. Community Partners also conducted in-person and digital outreach to drive attendance to SCAG's existing Open House workshops and encourage survey participation. In total, Community Partners from across the region collected more than 500 surveys.

Community Partners collected feedback through presentations and convenings that responded to the draft Connect SoCal goal priorities provided by SCAG and the consultant team at the start of the engagement process and listed in Section III of this report. Overall, community members agreed with the general direction and intent proposed in each Connect SoCal topic but offered more nuanced viewpoints, priorities, and concerns based on their experiences. Many communities raised transportation safety and accessibility, housing quality and affordability, environmental health, and high-quality job creation and small business retention as key priorities for Connect SoCal 2024.

Key takeaways that emerged from the community engagement process are summarized below:

- 1. Limited transportation options and the housing affordability crisis are affecting quality of life issues across the region, particularly in historically disinvested areas. For every Connect SoCal topic, community members voiced concerns about transit safety, accessibility, and high housing costs. Feedback from neighborhoods served by LA Metro agreed that more affordable housing should be built adjacent to transit stations, while communities outside LA advocated for more frequent and diverse transit services (fixed bus route, paratransit, bike share, etc.). Many felt that these investments could help reduce the unhoused population and increase access to quality jobs and other destinations without increasing car dependency. The strategies proposed in Connect SoCal should address existing disparities across mobility and housing issues and present concrete solutions that prioritize vulnerable communities.
- 2. Improvements in infrastructure and amenities should be coupled with direct benefits and protections for residents and small businesses at risk of displacement. Citing increasing costs and ongoing environmental harms, several communities called for holistic investment strategies that cut across Connect SoCal topics. Example co-benefits community members shared were low-to-no cost transit fares for key populations, rent control measures, and support for small businesses, including street vendors. Others advocated for prioritizing climate infrastructure improvements, such as electric vehicle charging stations and building electrification, and subsequent high-quality job opportunities in historically disinvested communities. Connect SoCal should recognize the challenges and opportunities for advancing its

EstolanoAdvisors.com Page 2 of 20

- goals and promote anti-displacement strategies that prevent further harm to vulnerable populations.
- 3. While community members appreciated the opportunity to provide feedback on Connect SoCal, many want concrete strategies with performance metrics incorporated into the plan along with more frequent engagement with SCAG. Several residents raised the importance of ongoing touchpoints and requested updates on Connect SoCal's implementation. Many shared mechanisms for future engagement, such as short check-in surveys, neighborhood visits from SCAG officials, and the formation of a community roundtable, to name a few. To encourage transparency and trust with communities, some residents recommended community performance metrics that track Connect SoCal's progress, such as health conditions and conservation efforts. SCAG should explore options for maintaining communication with Community Partners and residents beyond the final plan adoption.

III. SUMMARY FEEDBACK BY GOAL TOPIC

A. Mobility – Build and maintain a robust transportation network.

Draft Goal priorities:

- 1) Create more connections across travel modes;
- 2) Increase reliable, accessible, affordable, and quality travel options;
- 3) Increase opportunities to walk, bike, or take transit.

Community Priorities:

Communities across the SCAG region emphasized safety concerns for bicyclists and pedestrians and called for infrastructure that promotes alternative modes of transportation rather than vehicles.

- Pedestrian Safety: Community members highlighted the dangers of abandoned scooters and speeding scooters on sidewalks, the necessity of well-paved and wellmaintained streets (especially for wheelchair users), the need for brighter lights near bus stops, and the need for more crossing guards.
- Alternative modes of transportation: Community members suggested strategies for promoting car alternatives, including funding a mix of transit options—such as buses, trains, streetcars, pedi-cabs, and paratransit—and better first- and last-mile options. Participants also want to see prioritization for bus- and bike-only lanes over car lanes and more transit stations. Community members added that transit and other modes should connect residents to more destinations through longer bus routes, for example. Community Partners in Orange County, in particular, want better connections between central Orange County and other counties in the region through more rail infrastructure.¹

EstolanoAdvisors.com Page 3 of 20

¹ Santa Ana Active Streets

²Orange County Environmental Justice Education Fund

- Parking and affordable electric vehicle charging: Some participants raised the need for more neighborhood parking and more places to affordably charge electric vehicles, especially for low-income communities.
- More reliable transit: Community members expressed that more frequent, better-maintained, faster, and more reliable transit is needed since many residents rely on transit. One Community Partner also noted that increased reliability would incentivize greater public utilization of transit services. Another Community Partner that serves the disabled community shared that paratransit services are not reliable and needs vast improvements.
- Accessible and affordable transportation: Community members emphasized the importance of accessible and affordable transit for all members of the public, with some participants also advocating for discounted or free transit ridership to seniors, children, and low-income individuals.
- Changes to land use to support reduced vehicle miles traveled: One group of participants recommended changing planning and zoning regulations to allow people to live closer to where they work, reducing the need for travel.

Participants also suggested that SCAG learn from other cities around the world that have successfully implemented sustainable transportation models.

Challenges for Implementation at Local Level:

Several challenges for implementation at the local level surfaced in discussion with community members. Participants expressed opposition to policy solutions that center cars and caraccommodating infrastructure over public transit. One group highlighted how subsidizing electric vehicles and self-driving cars incentivizes driving and fails to address the problems with cars like traffic, air pollution, and the danger they pose to other drivers, pedestrians, and bikers. Rather than use public funds to build new highways or car infrastructure, local governments could offer subsidies for electric bicycles or remodel existing highway systems to support more bus and rail. These participants recommended more events like CicLAvia, where streets are closed to car access, as opportunities to promote safe, healthy, and environmentally friendly mobility.³

Concerns with the safety and accessibility of public transit were echoed across feedback sessions, with several participants noting barriers including the cost of fares, poorly maintained escalators and elevators at Metro stations, low Metro ridership, and unsafe bus shelter locations. Challenges with Uber and Lyft dominating the rideshare industry were discussed as well as suggestions for local governments to start their own city rideshare programs. Participants discussed the dangers of shared bike lanes and how separating car traffic from other transportation modes would be safer. Other feedback revolved around a lack of trust in requirements for electric vehicle incentives which could prevent community buy-in for implementation.

_

³ Los Angeles Ecovillage Institute

B. Communities – Develop, connect, and sustain communities that are livable and thriving.

Draft Goal priorities:

- 1) Improve access to transit and jobs;
- 2) Integrate a regional development pattern with the transportation network;
- 3) Meet regional housing needs.

Community Priorities:

Throughout feedback sharing sessions, participants circulated ideas and priorities for livable and thriving communities.

- Engagement: Community members overwhelmingly agreed on the importance of their involvement and opportunity to provide future input regarding Connect SoCal. In particular, youth participants asserted their desire to be involved in community improvement strategies and have access to resources and opportunities.⁴
- Quality and affordable housing: Access to amenities, especially quality and affordable housing during a housing crisis, was another priority that emerged among community participants. Residents shared concern with the number of people who are unhoused in the region and suggested that providing housing, specifically multi-family and dense housing, would result in safer sidewalks and transit facilities. Instead of promoting the building of new housing, participants supported infill infrastructure as a strategy to revitalize vacant buildings while also discouraging exurban development in conservation areas. Residents in multiple engagements called for mandating rent-controlled housing, particularly near transportation nodes, as a key affordable housing preservation strategy.
- Amenities near housing: Residents also expressed a preference for more parks and grocery stores near housing. One group suggested structuring development patterns in the SCAG region around small community hubs that are accessible by walking, biking, or rail.
- Clean and safe streets: From tidying street litter to reducing the prevalence of liquor and other substances in disinvested zip codes, residents felt their communities would benefit from safer and cleaner streets.⁵

Challenges for Implementation at Local Level:

Community Partners shared that community members wanted to see more alignment of local and regional mitigation initiatives, including connecting non-profit conservation efforts, the State's 30x30 commitment, and Connect SoCal; connecting the Regional Transportation Plan and Sustainable Communities Strategy to local efforts to implement Climate Action and Adaptation Plans; and other concrete connections between implemented policies and overarching Connect SoCal goals. Community members discussed a lack of trust in SCAG and skepticism around its effectiveness, source of funds, and lack of prior community involvement. Residents would like to see SCAG representatives and local officials visit their communities and see areas of concern first-hand. To receive ongoing feedback, SCAG could have a comment

EstolanoAdvisors.com Page 5 of 20

⁴ Strategic Action for a Just Economy, Central City Neighborhood Partners

⁵ Latino Health Access, Central City Neighborhood Partners

box where community members can write or submit pictures of areas of concern within their community. One group also pointed to the need for consistent survey collection to detect community issues. Another group suggested SCAG create a mobile application to connect survey participants with the specified contact points for their local jurisdiction. These communities shared a desire to be informed and be able to participate despite language barriers.

C. Environment – Create a healthy region for the people of today and tomorrow.

Draft Goal priorities:

- 1) Reduce greenhouse gas emissions and other pollutants;
- Conserve open space and farmland;
- 3) Help the region grow sustainably.

Community Priorities:

Concerning the environment and ways to help create a healthy region, community members advocated for more green space and better access to parks and open space, including through better transit connectivity.

- Inclusive conservation: One group highlighted how the definition of conservation should be as broad and inclusive as possible to include restoration, resilience, and reclamation, for example.
- Air quality and pollution: Residents brainstormed pathways to improving air quality
 and reducing air pollution, such as the preservation and enhancement of natural and
 working lands, infill development, transition to zero and near-zero vehicles, setting and
 attaining building electrification goals, mitigation of road congestion, and prohibition of
 new fossil fuel infrastructure.
- Clean streets, litter, and recycling: Street cleanliness was a core priority for community members, who called for more frequent and vigilant litter cleanup. One Community Partner also noted that participants want to see more programs that promote the use of recycled materials.

Challenges for Implementation at Local Level:

Residents wanted to see more alignment between conservation policies, such as land protection and restoration policies and complementary work, such as the housing mandate. Strong community involvement throughout the strategizing and implementation of policies remained a key request for participants. One group suggested creating a collaborative roundtable for conservation groups.

D. Economy – Support a sustainable, efficient, and productive regional economic environment that provides opportunities for all.

Draft Goal priorities:

1) Support new jobs through transportation investments and increased competitiveness;

EstolanoAdvisors.com Page 6 of 20

2) Support efficient and resilient goods movement.

Community Priorities:

Accessing jobs closer to home with better pay and benefits was a shared priority among residents.

- Livable wages: Individuals emphasized the importance of livable wages in enabling people to access housing and other basic needs.
- Infrastructure Investments: One group of participants believed new transportation infrastructure could provide new and better-paying jobs in their Orange County region. Other groups called for more conservation funding, high-quality and affordable housing, and economic opportunities.
- **Support for small businesses:** Greater support for small businesses, such as street vendors, came up as an important discussion point as well.

Challenges for Implementation at Local Level:

Community members criticized high taxes and costs of living as challenges which exacerbate issues that affect low-income and disinvested zip codes in the SCAG region.⁷ One group noted how corporations like Amazon create an expectation of fast delivery of goods which contributes to unjust and harmful work conditions that disproportionately burden low-income communities. This group called for more local production of goods and services.⁸ Some participants felt the focus on economic goals conflicts with the mobility and community goals; they perceived the pursuit of economic growth as the cause of the social and environmental justice challenges in the region. They suggested SCAG instead consider working toward de-growth and addressing the harm caused by past economic growth.⁹ Participants identified training and outreach to communities on where and how to apply for jobs as necessary.

E. Equity and Resilience

Draft Goal priorities:

- 1) Ensure safe streets and walkable neighborhoods close to transit;
- 2) Locate jobs near housing;
- 3) Improve access to goods and services;
- 4) More affordable housing and better housing affordability;
- 5) Dependable transportation system;
- 6) Improved mobility and travel modes to reduce emissions.

Community Priorities:

Community Partners reported persistent concerns among residents about equity and resilience in their communities. Groups highlighted the need for long-term accommodations for vulnerable

EstolanoAdvisors.com Page 7 of 20

⁶ Orange County Environmental Justice Education Fund

⁷ Latino Health Access

⁸ Orange County Environmental Justice Education Fund

⁹ Los Angeles Ecovillage Institute

populations, such as elderly people, displaced and unhoused people, people of different gender identities, people with disabilities, and low-income people of color.

- Priority populations: Residents provided crucial perspectives on how to make goals like transportation-centered housing, electric vehicles, building electrification, high-quality jobs, complete streets, and public transportation more equitable and accessible for these priority populations. Regarding the needs of the elderly, one group surfaced a suggestion that seniors should be included directly in the description of Connect SoCal 2024 rather than under the umbrella of all ages.
- Literacy- and digitally-inclusive accommodations: To enhance equitable access to safer roads and healthy transportation options, groups offered suggestions including offering information on community services in various languages at bus stops; translating transportation apps and content into all languages spoken by local communities with accommodations for various literacy levels; providing more convenient and effective digital interactions to allow less technologically literate people to access information.
- Community involvement: Regional planning should incentivize resilience and sustainability and incorporate meaningful community involvement throughout decisionmaking processes.

Challenges for Implementation at Local Level:

Community members identified how public transit is extremely segregated and almost exclusively used by low-income people of color. Residents pointed out the difficulty in encouraging the use of public transit by people from different racial, social, and economic backgrounds. Considering how housing and transportation have historically disproportionately harmed minority communities and ethnic enclaves, new infrastructure should remain affordable and effective for low-income residents.

Communities would like to understand and stay informed about the timeline for implementation of SCAG projects, particularly around affordable housing, and better job opportunities. In terms of long-term regional resilience, one group of participants reflected how the pandemic epitomized the deadly consequences and risks faced by minority elderly communities, especially those with limited English. To this point, capturing long-term health metrics is fundamental. The lack of health equity metrics, particularly for Asian populations who are often categorized together, contributes to policy that overlooks significant health equity discrepancies.¹⁰

. .

¹⁰ Save Our Seniors Network

IV. COMMUNITY PARTNER PROFILES

Bike Ventura County (BikeVC) | Bike Ventura County's mission is to grow a safe, healthy community through equitable bicycle education, empowerment, and advocacy. BikeVC currently provides youth and adult bike skill and safety education to over 1,500 students annually and has two nonprofit shops providing low-cost bike repair solutions from donated bicycles and parts.

Summary of Engagement Activities

- Promoted SCAG-hosted and other Connect SoCal workshops / events
- April 16, 2023 Conducted surveys at the Annual Earth Day EcoFest at Ventura Charter School, Ventura
- April 29, 2023 Conducted surveys at the Día De Los Niños Celebration, Oxnard

California Walks | California Walks works to create safe, just, and inclusive streets and public spaces. California Walks partners with state agencies, organizations and communities to establish and strengthen policies and practices that support pedestrian safety and healthy, walkable communities. California Walks works to expand and strengthen a network of community organizations working for pedestrian safety and community walkability through equity, engagement, education, advocacy and collaboration.

Summary of Engagement Activities

Promoted SCAG-hosted and other Connect SoCal workshops / events

Center for Community Action and Environmental Justice (CCAEJ) | CCAEJ is a progressive, base-building, non-profit organization bringing communities together to find opportunities for cooperation, agreement and problem solving in improving their social and natural environment. Using the lens of environmental health to achieve social change, we work within communities to develop and sustain democratically based, participatory decision-making that promotes involvement of a diverse segment of the community in ways that empower the community. With its beginnings in 1978 and success in achieving institutional change, CCAEJ has become a highly respected voice for disproportionate communities of color in the Inland Empire region.

Summary of Engagement Activities

Promoted SCAG-hosted and other Connect SoCal workshops / events

Central City Neighborhood Partners (CCNP) | CCNP is a collaborative non-profit organization that primarily serves BIPOC community members by fostering partnerships in support of positive community change. By ensuring equal access to essential services, CCNP uplifts BIPOC families with direct links to rent assistance, food, and educational support for intergenerational households. CCNP is a trusted resource hub centrally located in the Westlake

EstolanoAdvisors.com Page 9 of 20

neighborhood of the City Los Angeles that fortifies resilient support in assisting the community to enrich their everyday lives.

Summary of Engagement Activities

- Promoted SCAG-hosted and other Connect SoCal workshops / events
- April 15, 2023 Conducted surveys at CCNP's Earth Day Event, Los Angeles
- April 19, 2023 Connect SoCal Presentation to CCNP Youth Council, Los Angeles
- April 22, 2023 Conducted surveys at Family Fun Day, Los Angeles
- May 11, 2023 Connect SoCal Presentation during CCNP Nutrition Course, Los Angeles
- May 16, 2023 Connect SoCal Plan Meeting, Los Angeles
- May 19, 2023 Connect SoCal Plan Meeting, Los Angeles

Summary of Feedback Received

- Youth were excited about the plan and asked for: (1) strategies to make streets safer, (2) increased bus frequency, (3) improved safety at bus stops and shelters, (4) and solar panels on residential and community spaces. Community members echoed these calls, especially for safer streets and increased bus frequency.
- CCNP members and youth were concerned about how to address the homelessness crisis, highlighting the need to work in community to address it. In tandem, members raised the need for more affordable housing, but some cautioned that home construction does not always address homelessness.
- Community members were interested in understanding when the Connect SoCal plan will be implemented and how it would impact them. Specifically, members wanted to understand who would benefit from new affordable housing, since many of the participants are on affordable housing waitlists.
- Street cleanliness and safety were also major concerns across the engagements.
 Some community members suggested issuing tickets for littering, more frequent trash pickup, and more street lighting. Others suggested more security in areas like parks.
- Community members also want to dedicate more attention to public spaces. Specifically, they called for designated spaces for street vendors since they often take up room on sidewalks. Community members also want more park space that is safe and clean and where their children can spend time.
- Community members were interested in learning more about the concept of creating jobs near where people live.
- Community members want SCAG to visit their community to see and understand their areas of concern. They also requested a comment box to share issues with SCAG.

Day One | Day One is a community-based nonprofit organization with a 35-year history of providing effective, high quality and culturally-sensitive public health education, intervention, and

EstolanoAdvisors.com Page 10 of 20

policy development in the San Gabriel Valley. Our mission is to build vibrant, healthy cities by advancing public health, empowering youth, and igniting change. Our vision is to create a healthy, connected, vibrant world. Our team has learned the importance of listening, learning, and leading. Youth have always been at the heart of our program and are instrumental in guiding the direction of our efforts.

Summary of Engagement Activities

- Promoted SCAG-hosted and other Connect SoCal workshops / events
- May 10, 2023 Connect SoCal Presentation at Day One Youth Advocate Meeting, Pasadena
- May 22, 2023 Connect SoCal Presentation at Foothill League of Women Voters, Pasadena 100, and Pasadena Complete Streets Coalition Meeting, Pasadena (Virtual)

Summary of Feedback Received

- Students shared that transportation should be a larger community focus, especially transit given that many people can't afford a car and instead take the bus. They want to see transit improvements such as more Metro stations, longer bus routes, and more bike lanes.
- Community members and youth also raised concerns about ways to reduce greenhouse gas emissions through the plan. Students also want more green space, especially near roads and highways.
- Community members were interested in whether the Inflation Reduction Act would be mentioned in the Connect SoCal plan.

Friends of Harbors, Beaches and Parks (FHBP) | Friends of Harbors, Beaches and Parks' mission is "to promote, protect, and enhance the harbors, beaches, parks, trails, open spaces, natural preserves, and historic sites in Orange County."

Summary of Engagement Activities

- Promoted SCAG-hosted and other Connect SoCal workshops / events
- May 2, 2023 Connect SoCal Workshop, Orange County (Virtual)
- May 9, 2023 Connect SoCal Presentation to Power in Nature Southland Regional Group (Virtual)
- May 15, 2023 Connect SoCal Presentation to Power in Nature Southland Regional Group (Virtual)

Summary of Feedback Received

 Participants shared that aligning Connect SoCal with other conservation planning efforts, including 30x30 would help bolster the goals of each. They also suggested that aligning SCAG's other work, such as the housing mandate, with

EstolanoAdvisors.com Page 11 of 20

- conservation efforts would help support community-driven work and help SCAG and its partners meet their goals.
- Participants emphasized the importance of community involvement, including conservation groups, in Connect SoCal development to ensure that conservation and environmental policies are adequately addressed. Some participants would like to learn about future Connect SoCal feedback opportunities. However, others were curious about how the conservation community would benefit from being involved with Connect SoCal.
- Participants also emphasized that conservation and the environment should be incorporated throughout the plan. They added that the conservation definition should be broad (e.g. "not just land protection, but also restoration, resilience, and reclamation"). One group noted that conservation needs to be called out separate from land use.
- Participants were interested in learning about advance mitigation to fund conservation efforts.

Latino Health Access (LHA) | LHA is a non-profit public health organization founded in 1993 with the mission to partner with communities to bring health, equity and sustainable change through education, services, consciousness-raising, and civic participation. The Community Health Worker/Promotor model is the driving force for the organization to reach and engage working-class Latinx communities and other communities of color in Orange County. LHA facilitates core programming in the areas of chronic disease prevention and management, children and youth engagement, mental health and emotional wellness, civic and community engagement and active transportation.

Summary of Engagement Activities

- Promoted SCAG-hosted and other Connect SoCal workshops / events
- April 22, 2023 Conducted surveys at Sana Ana Fit Run, Santa Ana
- May 1, 2023 Conducted surveys at Santa Ana High School, Santa Ana
- May 19, 2023 Connect SoCal Presentation to LHA Youth, Santa Ana
- May 22, 2023 Connect SoCal Presentation to LHA Staff, Santa Ana (Virtual)
- May 24, 2023 Connect SoCal Presentation to LHA Membership, Santa Ana

Summary of Feedback Received

- All groups agreed that there is a housing crisis and a need for more affordable, quality housing. Youth cited concerns about their ability to access quality housing in the future and about access to affordable healthcare. Staff added that more housing assistance programs are needed to support residents with securing housing and that there should be less liquor and other substances in disinvested zip codes.
- Across all groups, participants raised concerns about street safety and facilities.
 Youth called for improvements to bike and pedestrian infrastructure; members called for more bus and rail routes and higher frequency; and staff emphasized

EstolanoAdvisors.com Page 12 of 20

- the need for better transportation access for residents who use wheelchairs. Members also called for more transit accessibility, including free fares.
- Members emphasized that low-income households are the most impacted by the region's challenges. Staff added that increased taxes and cost of living exacerbate the issues that these households face.
- Members and staff also raised economic concerns, such as ensuring that small businesses have the access they need to thrive. Staff also noted that increased wages would improve residents' access to quality housing.
- Each group also noted environmental concerns related to air pollution and congestion, street cleanliness, and materials recycling.
- Recommendations for Connect SoCal included (1) more consistent survey collection as a means of identifying community issues, and (2) more micro-level analysis of impacts since the four goal areas impact each community differently.

Los Amigos de la Comunidad | The mission of Los Amigos de la Comunidad, Inc is: To increase the capacity of the underserved communities of the Imperial Valley and intertwined regions facing socio-economic and environmental injustices, health care access disparities and institutional discrimination. Los Amigos de la Comunidad, Inc is dedicated to building capacity of underserved communities from the ground-up with an emphasis on communities facing socio-economic and environmental injustices and challenges, lack of educational opportunities, poor infrastructure, lack of affordable and adequate housing by using culturally competent and relevant organizing and advocacy methods. Capacity building includes civic engagement, direct organizing/advocacy, creating access to resources and fostering leaders from the underserved communities to become their best advocates and take control of their issues focusing on the most underserved; people living below, at or just above the poverty level, people of color, immigrants, women, undocumented, LGBQT, homeless, farmworkers and other marginalized/disenfranchised subgroups within our region.

Summary of Engagement Activities

- Promoted SCAG-hosted and other Connect SoCal workshops / events
- April 16, 2023 Connect SoCal Presentation at Velocity, El Centro
- April 27, 2023 Connect SoCal Workshop, Niland
- May 5, 2023 Connect SoCal Presentation at 5 de Mayo Taco Festival, Brawley
- May 6, 2023 Connect SoCal Presentation at Calexico Community Center, Calexico
- May 22, 2023 Los Amigos SCAG Platica, Brawley
- Conducted surveys at community events around the valley

Summary of Feedback Received

- Overall, participants were not familiar with SCAG and its jurisdiction, but were appreciative of the opportunity to provide input.
- Participants shared concerns about the lack of job opportunities in the region and the number of low-paying jobs. They added that there needs to be more jobs with

EstolanoAdvisors.com Page 13 of 20

- better salaries and benefits, more job training, and tailored outreach to the community about how to apply for openings.
- Participants were also concerned about the air quality in the area and the prevalence of respiratory illnesses such as asthma in the community. They want to see a plan to improve the air quality.
- Participants wanted to ensure that perspectives of people who live near the US-Mexico border are considered in the plan.

Los Angeles Ecovillage Institute | Los Angeles Ecovillage Institute's mission is to demonstrate higher quality living patterns at lower environmental impacts by maximizing beneficial connections between the ecological, economic and social systems of a neighborhood. The Ecovillage has been a resource for the Koreatown community for the past 30 years, providing affordable, ecological housing and a range of programming on neighborhood resilience topics.

Summary of Engagement Activities

- Promoted SCAG-hosted and other Connect SoCal workshops / events
- April 16, 2023 Conducted surveys at CicLAvia, Los Angeles (Mid-City/Pico Union)
- April 17, 2023 Connect SoCal Presentation to Urban Soil / Tierra Urbana Co-Op, Los Angeles
- April 18, 2023 Connect SoCal Presentation to Rampart Village Neighborhood Council, Los Angeles
- April 21, 2023 Reimagining a Resilient and Regenerative LA Connect SoCal Workshop, Los Angeles
- May 6, 2023 Connect SoCal Workshop, Los Angeles

Summary of Feedback Received

- Overall, participants raised concerns with existing transportation systems and suggested that changes to zoning could better enable residents to live near their workplaces and recreational activities, which would ultimately lead to less required travel.
- Participants highlighted the need for more "reliable, frequent, and well-maintained public transit," citing that current transit options are "unreliable, inconsistent, and poorly maintained." One group noted concerns about low transit ridership and that cleanliness is a leading reason. Another group added that ADA accessibility at stations can be challenging since elevator maintenance is unreliable. The group suggested that Metro should have an increased maintenance budget to address these issues. Participants also shared that public transit should be free.
- Protected bike lanes and dedicated bus lanes were also topics of concern.
 Participants called for more bike lanes, but discouraged the use of shared bus / bike lanes due to safety concerns for bicyclists. They also suggested car-free

EstolanoAdvisors.com Page 14 of 20

- streets, better first/last mile connections, more connected bike lane systems, a street-car system, bicycle co-ops (as pedi-cabs), city-owned ride-share, and more small businesses in Metro stations to increase safety.
- Overall, participants want to see bicycle and transit infrastructure prioritized over car infrastructure and discouraged the expansion of freeways. This includes moving away from policy solutions that incentivize electric vehicles since this still incentivizes driving, and battery production has harmful impacts.
- Participants were concerned with shared electric scooters, which users drive fast on sidewalks and park across pedestrian spaces, and wanted to know how governments would address them.
- Participants also highlighted the need for more affordable housing for people who
 are unhoused since many need to use transit as shelters. Affordable housing
 should be multi-family and dense.
- Participants were also concerned about the fact that local governments can ignore the recommendations in plans like Connect SoCal, and that these agencies should focus on implementing their existing plans. Participants added that there should be more transparency and accountability for implementation, which can be possible through coordination between government agencies and community groups.
- Participants were concerned with the Economy goal area, given that they found economic growth to be in direct conflict with the social and environmental goals.

Orange County Environmental Justice Education Fund (OCEJEF) | Founded in 2016, OCEJEF's mission is to bring the fight for environmental justice to Orange County through advocacy, community mobilization, systemic transformation, scientific investigation, and public accountability. We work a lot around sustainable land use, and a transition to a renewable and restorative economy, including safe and accessible clean energy transportation.

Summary of Engagement Activities

- Promoted SCAG-hosted and other Connect SoCal workshops / events
- April 21, 2023 Connect SoCal Presentation to the Santa Ana Climate Resiliency Coalition, Santa Ana
- May 25, 2023 Connect SoCal Workshop, Orange County (Virtual)

Summary of Feedback Received

- Participants emphasized the need for Connect SoCal to connect to local efforts and plans such as climate adaptation plans and vice versa. Others added that the improvements need to remain accessible for low-income residents. They also encouraged local officials to visit their communities to see their unique challenges.
- Participants were concerned with housing affordability and accessibility and emphasized the need for rent control to ensure that new development remains accessible. Participants also agreed that housing should be located near

EstolanoAdvisors.com Page 15 of 20

transportation and be mixed-use. One group added that vacant buildings should be rehabilitated for housing, rather than focusing on new development, since there are more vacant homes than people who are unhoused in Southern California.

- Participants were also concerned with transportation accessibility and complete streets and suggested: (1) an app for mapping transit routes (similar to one in Seattle), (2) safer and more accessible sidewalks, (3) protected bike lanes, and (4) more transit fare exemptions.
- Some community members called for more vehicle electrification assistance for low-income communities. One example of this would be free electric vehicle charging stations that are solar-powered.
- Participants want to preserve natural land to provide open space and to address air quality issues. They called for more collaboration with Indigenous communities in conversations about land and water through rematriation.
- Participants suggested adding goals related to building electrification, given the climate footprint of buildings and the public health impacts of gas stoves. Some added that there should be more local power creation, and that there should be a ban on new fossil-fuel infrastructure.

Santa Ana Active Streets (SAAS) | SAAS is a community-based coalition with the mission of cultivating diverse community participation in creating a safe and accessible environment for active transportation in Santa Ana. Formed in 2013, our vision is to empower residents to become engaged participants in the emerging active transportation movement in Santa Ana by hosting community events, partnering with local organizations, and working directly with city officials.

Summary of Engagement Activities

- Promoted SCAG-hosted and other Connect SoCal workshops / events
- May 8, 2023 Connect SoCal Presentation to Willard Neighborhood Association, Santa Ana
- May 18, 2023 Connect SoCal Presentation to SAAS Volunteer and Programs Meeting, Santa Ana

Summary of Feedback Received

- Participants want to see safer streets, with more crossing guards and well-paved facilities. They added that it needs to be easier to incorporate crossing guards into safety strategies. Participants also raised parking as a needed strategy, but noted that this isn't a long-term solution.
- Participants raised many ideas related to better transit, including: (1) reliable, frequent, and fast transit (most popular); (2) better facilities for walking, biking, and rolling (also most popular); (3) increased number of destinations that can be reached by walking, biking, or rolling (third most popular); (4) lighting at bus stops; (5) vouchers for student bus passes; (6) increased connectivity and transit

EstolanoAdvisors.com Page 16 of 20

- frequency, especially on rail, between Orange, San Bernardino, and Riverside counties; and (7) bus stops as an opportunity to share information on community services (in multiple languages).
- One participant shared that zero emission vehicles incentives and infrastructure are not as high of a priority.
- One participant found the plan development to be challenging to grasp, preferring to focus attention on short-term issues such as parking access.

Save Our Seniors Network (SOSN) | SOSN is an all-volunteer network of individuals and organizations working to promote, protect, and advocate for culturally competent, community-led healthcare, based on compassion not profits, for Japanese-American, limited-English proficient, immigrant, and all vulnerable seniors.

Summary of Engagement Activities

- Promoted SCAG-hosted and other Connect SoCal workshops / events
- May 4, 2023 Connect SoCal Presentation to SOSN Members, Los Angeles (Virtual)
- May 16, 2023 Connect SoCal Presentation to SOSN Executive Committee, Los Angeles (Virtual)
- May 23, 2023 Save Our Seniors Network Open House Workshop: Our Elders in 2040, Torrance
- May 25, 2023 Our Seniors in 2050 Connect SoCal Workshop (Virtual)
- May 19, 2023 Conducted surveys at Nijya Market, Torrance

Summary of Feedback Received

- Participants raised the need for more connections between Connect SoCal and local policies given that SCAG cannot enforce the plan's goals. This related to the need for more coordination between agencies. They added that there is skepticism around SCAG's effectiveness, transparency, sources of funds, and history of community involvement. Others noted that major infrastructure investments have historically harmed minority communities, especially due to air quality impacts.
- Participants suggested that there should be clear performance metrics from previous and future Regional Transportation Plans to measure progress. They also added that there should be more mention of ways for communities to engage with housing and transportation planning locally.
- Participants emphasized that the plan needs an intergenerational connection and a stronger emphasis on the needs of the elderly. Given that elderly require greater levels of care, participants were concerned by the lack of health equity metrics in the plan. Participants added that the plan should more clearly point out the impacts of the environment on health.
- Participants shared that the "sandwich generation," or those who care for a parent over 65 and have a child under 18, are heavily dependent on commuting.

EstolanoAdvisors.com Page 17 of 20

- For elders who don't have personal transportation, the location of services is also very important.
- Participants wanted to see a larger emphasis on connections to nature and strategies to address homelessness humanely.
- Participants were concerned with the slow pace of changing land use designations and emphasized the need to address airports that continue to operate in residential areas.

Southern California Resource Services for Independent Living (SCRS) | Southern California Resource Services for Independent Living's mission is to empower individuals with any disability of all ages to become independent through employment, education and community service.

Summary of Engagement Activities

- Promoted SCAG-hosted and other Connect SoCal workshops / events
- May 19, 2023 Connect SoCal Presentation to SCRS Consumers, Downey

Summary of Feedback Received

- Many participants raised that paratransit services are not reliable. As a result, many participants have to rely on public transportation, which feels less safe. Some added that they feel more understood on paratransit than on bus or rail transit due to their disabilities.
- Participants shared that safety and operator compassion and understanding also stand out, but participants did not elaborate on why.

Strategic Action for a Just Economy (SAJE) | SAJE builds community power and leadership for economic justice. We are driven by a vision of a society where justice and equity are the foundation of community development, where communities are stable, and where workers and tenants have the same rights, stature, and decision-making power as corporations and property owners. Our four main areas of work are around Tenant Rights and Policies, Healthy Housing, Equitable Development and Transit.

Summary of Engagement Activities

May 18, 2023 – Connect SoCal Presentation to SAJE Members (Virtual)

Summary of Feedback Received

- Participants were curious about how the Connect SoCal goals would be implemented.
- Participants were concerned about the high cost of housing and access to amenities in their neighborhoods now and in the future. Youth and parents

EstolanoAdvisors.com Page 18 of 20

- agreed that more open space and other amenities are needed for youth in their communities.
- Participants added that there needs to be more accessible transportation that is also reliable, safe, and affordable. Participants specifically called for fareless transit, better safety on transit, electric transit vehicles, and longer transit routes. Participants also shared that community members don't trust the requirements for electric vehicle incentives.

Uplift San Bernardino/Making Hope Happen Foundation | The Making Hope Happen Foundation engages people, builds partnerships, provides leadership, and delivers resources where they are needed to achieve a thriving and innovative community in which every student is a life-long learner and can be successful in meeting their hopes and aspirations. Uplift San Bernardino is a collective impact initiative, and the backbone organization is the Making Hope Happen Foundation. The mission of our collective is to build a generation of successful adults committed to growing roots in San Bernardino through neighborhood development, economic opportunities, and our greatest asset, our human capital.

Summary of Engagement Activities

- Promoted SCAG-hosted and other Connect SoCal workshops / events
- April 15, 2023 Connect SoCal Presentation to IE Tenants Union Meeting, San Bernardino County
- April 17, 2023 Conducted surveys at Small Business Resource Group, San Bernardino (Virtual)
- April 22, 2023 Conducted surveys at the City of San Bernardino's Arbor/Earth Day Revitalization, San Bernardino
- May 1, 2023 Conducted surveys at Community Council Meeting, San Bernardino (Virtual)
- May 17, 2023 Connect SoCal Presentation to the Neighborhood Association Council of San Bernardino, San Bernardino (Virtual)

Summary of Feedback Received

- Participants shared that they face more immediate needs than those captured in a plan with a 2050 time-horizon. The issue of greatest concern was housing security, and participants noted that concerns about this issue make it challenging to focus on other areas for improvement such as transportation. Participants agreed that affordable housing is not affordable on minimum wage. Despite these concerns, the group hopes that the plan will focus on addressing these housing issues.
- Alongside affordable housing, participants want to see solutions for people who
 are being displaced. They noted that while people who are unhoused are being
 forced out of parks, they don't have anywhere else to go.
- In addition to housing, participants called for more park access and better transportation and street safety given the number of speeding drivers. Survey

EstolanoAdvisors.com Page 19 of 20

participants added that traffic is increasing and roads are deteriorating, especially after the development of more distribution centers and the recent rains. Some also added that air quality and smog are major issues. Some survey participants shared that they'd like to see more shared mobility, such as ride-share and bicycle and scooter sharing. However, some also raised the challenges with maintaining these resources.

EstolanoAdvisors.com Page 20 of 20

Connect SoCal 2024: Survey Analysis & Summary

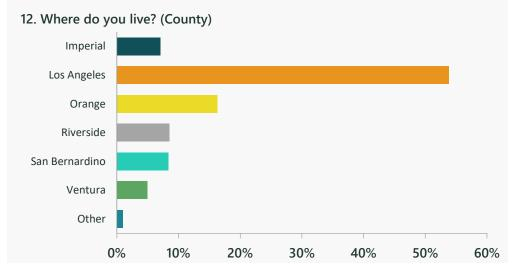
Background

On March 19, 2023, SCAG launched the Connect SoCal 2024 Survey to collect feedback from the public on during the initial outreach prior to the release of the draft Connect SoCal 2024 (Plan) in the fall. The survey consisted of 14 questions total: nine questions specific to the respondent's regional priorities, concerns and future vision, and five optional sociodemographic questions. Circulated concurrently with the public open-house workshops and pop-up events, the survey concluded on June 4, 2023, collecting a total of 3,683 responses. The feedback gathered will be used to assess the direction of Plan vision, goals and priorities.

The survey ran on two digital platforms, Esri Survey123 and SurveyMonkey. During the outreach phase of plan development, the survey was shared through various avenues: digital ads, billboards, transit shelter ads, radio ads, pop-up events, SCAG-hosted workshops, and ethnic newspaper outlets. The survey was made available in English, Spanish, Chinese (Traditional), Korean and Vietnamese. In addition, SCAG partnered with 15 community-based organizations (CBOs) to conduct strategic outreach including distributing paper surveys to key and historically underrepresented stakeholder groups. SCAG's CBO partners collected over 500 paper surveys. Early in the process, SCAG received feedback on the survey to encourage an opportunity for open-ended comments, to which SCAG responded by including the opportunity to email additional comments. SCAG also received critiques on the framing and unintended assumptions within the survey questions themselves.

Highlights

 A majority of the respondents who indicated their location reside in the Los Angeles County (53.86%), followed by Orange County (16.33%). About 1% of the respondents indicated they do not live within the SCAG region.



Of the choices provided for Q1. Regional Challenges, the top three chosen by those who
responded were: Shortage of affordable housing (51.24%); Limited reliable travel options
(37.29%); and Climate change impacts (33.08%).

- Of the respondents who answered **Q2. Vision**, the top three chosen to describe their future vision were: Healthy for all people to live in (52.73%); Prosperous, with economic opportunity for all residents (45.94%); and Safe for all modes of travel (39.17%). Other responses of note included: Public safety, Public transportation, Public and/or open spaces, Housing affordability, and Homelessness.
- From the Q3. Travel Mode Perceptions respondents:
 - 25.28% (top choice) indicated that they somewhat agree to be willing to pay for parking to be closer to their destination, whereas 21.22% (second choice) strongly disagreed.
 - 26.33% (top) somewhat agree and 18.91% (third choice) strongly agreed that they prefer remote or online options for their daily activities. The majority 31.78% neither agreed nor disagreed.
 - 39.69% (top) strongly agreed and 24.32% (second) somewhat agreed that they would take public transit if they lived closer to a bus stop or rail station.
- Of the **Q4. Travel Mode Preferences** respondents:
 - Preferences for driving alone (24.91%) and transit or rail (24.85%) were nearly even, followed closely by walk/bike/roll (23.86%).
 - However, for accessing school and/or childcare, the majority (37.56%) preferred to walk/bike/roll.
 - o For errands, the majority (41.92%) preferred to drive alone.

It is important to note that the responses to Q3. and Q4 may be influenced by latent demand, or the lack of information or of the infrastructure/mode option available.

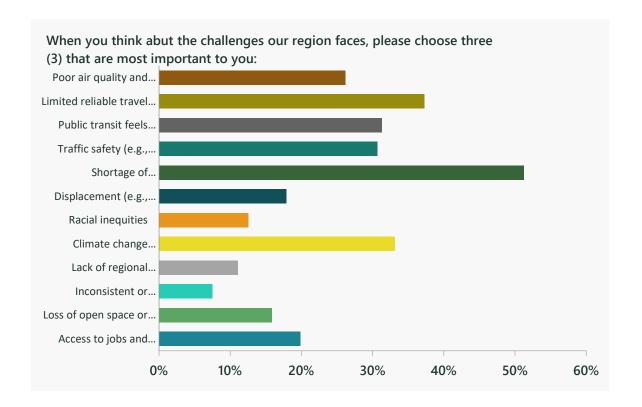
- The top three **Q5. Transit Improvements** chosen by respondents were: More comfortable routes for walking, biking or rolling (54.89%); More access to reliable, frequent and fast transit options (52.48%); and Improved street safety (49.44%).
- The top three **Q6. Land Use & Development** priorities chosen by respondents were: Housing that is affordable to people of all income levels (70.35%); More parks and open space (60.17%); and More sustainable designs to conserve water and energy in residential and public spaces (49.24%).
- Q7. Resilience: The majority of respondents found each shock and stressor to be very important, followed by important, in order for communities to be resilient. This speaks to many major events that have impacted communities (e.g., pandemic, utility disruptions, extreme weather events, natural disasters, etc.)
- **Q8. Equity (Transportation)**: The top three transportation-related equity priorities were: Fast, frequent and reliable transit and transportation options (62.58%); Safe streets for bicyclists and pedestrians (60.24%); and Access to everyday destinations (55.67%).
- **Q9. Equity (General)**: The top three regional equity priorities were: Housing affordability (67.29%); Air quality (40.26%); and Economic opportunities (33.34%). Clean water followed closely with 33.11%.
- For those who responded **to Q10. Age**, many fell into the 35-44 (20.31%), 45-54 (18.51%), and 56-64 (19.38%) age groups.

Full Survey Results

1. Regional Challenges

When you think about the challenges our region faces, please choose (3) that are most important to you.

CHOICE	# of RESPONSES	% of Q1 RESPONSES
Poor air quality and related health impacts	962	26.15%
Limited reliable travel options besides driving to everyday destinations (e.g., work, school/childcare, grocery stores, etc.)	1,372	37.29%
Public transit feels unsafe (e.g., due to other passengers' behavior, lack of bus stop lighting, adequate shading in extreme heat, etc.)	1,151	31.29%
Traffic safety (e.g., serious and fatal collisions)	1,127	30.63%
Shortage of affordable and diverse housing options	1,885	51.24%
Displacement (e.g., relocating due to eviction, extreme rent increases, etc.)	658	17.89%
Racial inequities	461	12.53%
Climate change impacts (e.g., extreme heat, drought, heavy storms, etc.)	1,217	33.08%
Lack of regional emergency preparedness (e.g., pandemics, earthquakes, wildfires, etc.)	408	11.09%
Inconsistent or unaffordable broadband/high-speed internet access	275	7.47%
Loss of open space or farm lands	582	15.82%
Access to jobs and economic opportunities	730	19.84%
TOTAL Q1 RESPONDENTS	3,679	

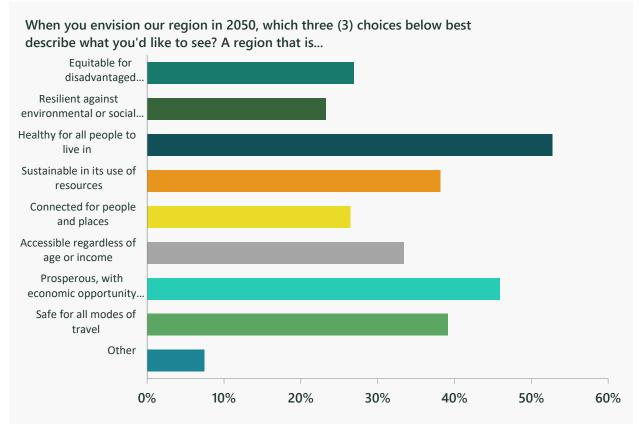


2. Vision

When you envision our region in 2050, which three (3) choices below best describe what you'd like to see? A region that is...

CHOICE	# of RESPONSES	% of Q2 RESPONSES
Equitable for disadvantaged populations	991	26.94%
Resilient against environmental or social shocks/stressors	856	23.27%
Healthy for all people to live in	1,940	52.73%
Sustainable in its use of resources	1,404	38.16%
Connected for people and places	974	26.47%
Accessible regardless of age or income	1,230	33.43%
Prosperous, with economic opportunity for all residents	1,690	45.94%
Safe for all modes of travel	1,441	39.17%
Other*	273	7.42%
TOTAL Q2 RESPONDENTS	3,679	

^{*}These figures only indicate the respondents who selected the "Other" option, which may be higher than valid responses.



Open-ended response to, "When you envision our region in 2050, which three (3) choices below best describe what you'd like to see? A region that is..."

Top responses demonstrated support for improvements with (from 249 usable comments):

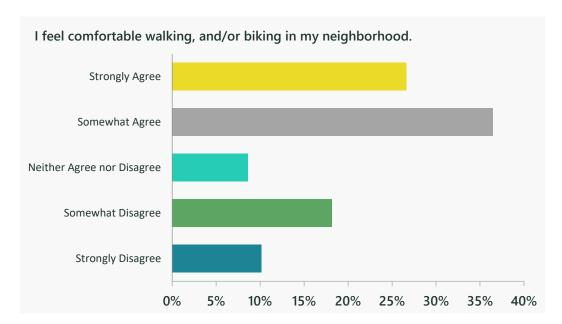
- Public safety (24)
- Public transportation (23)
- Public and/or open spaces (18)
- Housing affordability (15)
- Homelessness (12)

3. Travel Mode Perceptions

How strongly do you agree or disagree with the following statements?

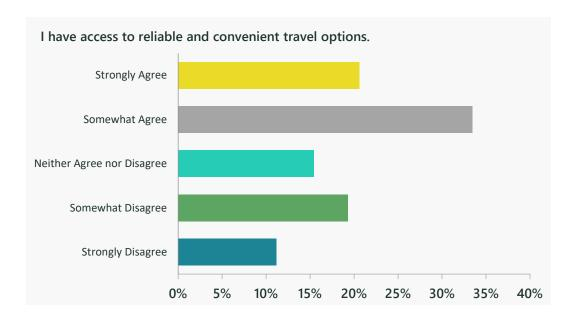
a. I feel comfortable walking and/or biking in my neighborhood.

CHOICE	# of RESPONSES	% of Q3.a RESPONSES
Strongly Agree	971	26.65%
Somewhat Agree	1,329	36.47%
Neither Agree nor Disagree	313	8.59%
Somewhat Disagree	662	18.17%
Strongly Disagree	369	10.13%
TOTAL Q3.a RESPONDENTS	3,644	



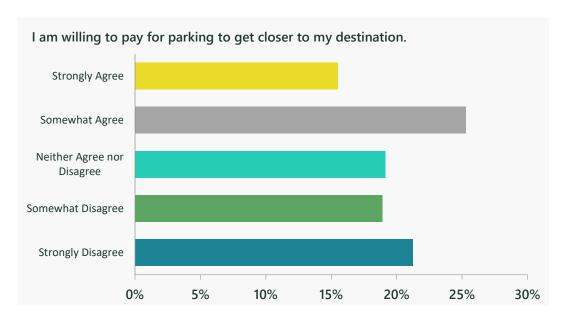
b. I have access to reliable and convenient travel options.

CHOICE	# of RESPONSES	% of Q3.b RESPONSES
Strongly Agree	747	20.60%
Somewhat Agree	1,214	33.47%
Neither Agree nor Disagree	560	15.44%
Somewhat Disagree	701	19.33%
Strongly Disagree	405	11.17%
TOTAL Q3.b RESPONDENTS	3,627	



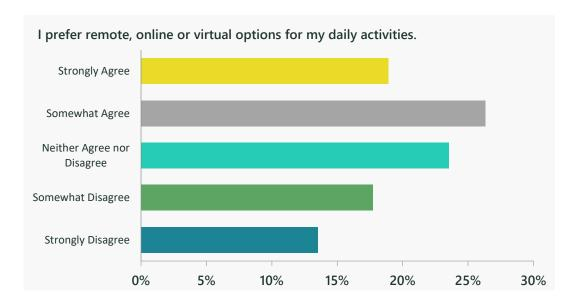
c. I am willing to pay for parking to get closer to my destination.

CHOICE	# of RESPONSES	% of Q3.c RESPONSES
Strongly Agree	560	15.49%
Somewhat Agree	914	25.28%
Neither Agree nor Disagree	691	19.11%
Somewhat Disagree	683	18.89%
Strongly Disagree	767	21.22%
TOTAL Q3.c RESPONDENTS	3,615	



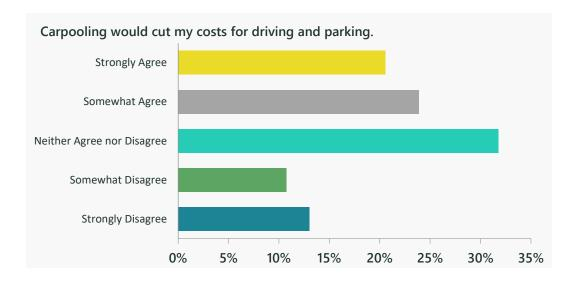
d. I prefer remote, online or virtual options for my daily activities.

CHOICE	TOTAL	% of Q3.d RESPONSES
Strongly Agree	685	18.91%
Somewhat Agree	954	26.33%
Neither Agree nor Disagree	852	23.52%
Somewhat Disagree	642	17.72%
Strongly Disagree	490	13.52%
TOTAL Q3.d RESPONDENTS	3,623	



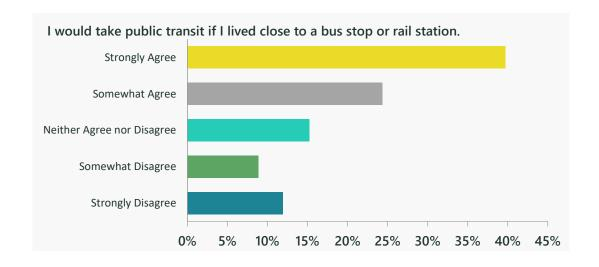
e. Carpooling would cut my costs for driving and parking.

СНОІСЕ	TOTAL	% of Q3.e RESPONSES
Strongly Agree	743	20.55%
Somewhat Agree	864	23.89%
Neither Agree nor Disagree	1,149	31.78%
Somewhat Disagree	389	10.76%
Strongly Disagree	471	13.03%
TOTAL Q3.e RESPONDENTS	3,616	



f. I would take public transit if I lived close to a bus stop or rail station.

CHOICE	TOTAL	% of Q3.f RESPONSES
Strongly Agree	1,439	39.69%
Somewhat Agree	882	24.32%
Neither Agree nor Disagree	552	15.22%
Somewhat Disagree	321	8.85%
Strongly Disagree	432	11.91%
TOTAL Q3.f RESPONDENTS	3,626	

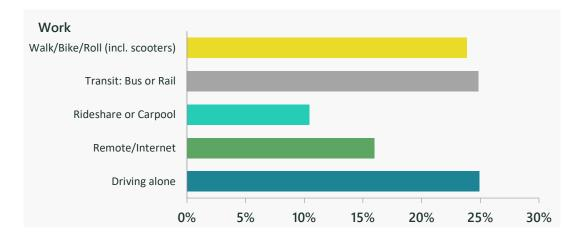


4. Travel Mode Preferences

What travel option would be your ideal mode to access the various activities below? Select your preference for each activity.

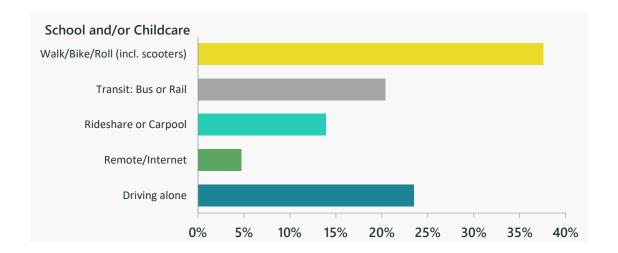
a. Work

CHOICE	TOTAL	% of Q4.a RESPONSES
Walk/Bike/Roll (incl. scooters)	824	23.86%
Transit: Bus or Rail	858	24.85%
Rideshare or Carpool	360	10.43%
Remote/Internet	551	15.96%
Driving alone	860	24.91%
TOTAL 4.a RESPONDENTS	3,453	



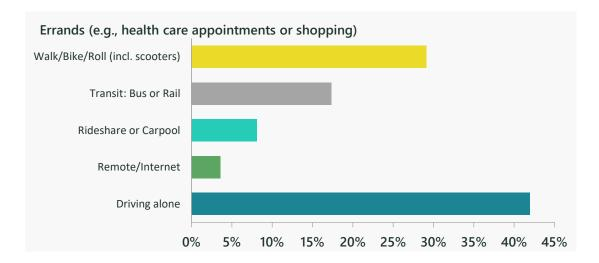
b. School and/or Childcare

CHOICE	TOTAL	% of Q4.b RESPONSES
Walk/Bike/Roll (incl. scooters)	1,280	37.56%
Transit: Bus or Rail	695	20.39%
Rideshare or Carpool	474	13.91%
Remote/Internet	160	4.69%
Driving alone	799	23.44%
TOTAL 4.b RESPONDENTS	3,408	



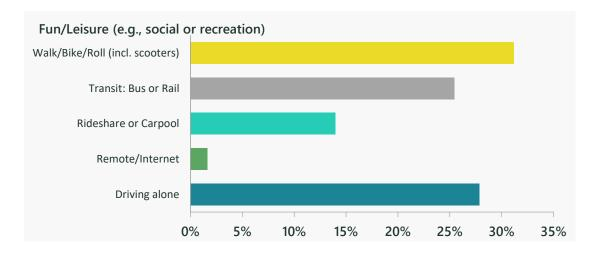
c. Errands (e.g., health care appointments or shopping)

CHOICE	TOTAL	% of Q4.c RESPONSES
Walk/Bike/Roll (incl. scooters)	1,044	29.14%
Transit: Bus or Rail	620	17.30%
Rideshare or Carpool	289	8.07%
Remote/Internet	128	3.57%
Driving alone	1,502	41.92%
TOTAL 4.c RESPONDENTS	3,583	



d. Fun/Leisure (e.g., social or recreation)

CHOICE	TOTAL	% of Q4.d RESPONSES
Walk/Bike/Roll (incl. scooters)	1,115	31.15%
Transit: Bus or Rail	910	25.43%
Rideshare or Carpool	499	13.94%
Remote/Internet	58	1.62%
Driving alone	997	27.86%
TOTAL 4.d RESPONDENTS	3,579	

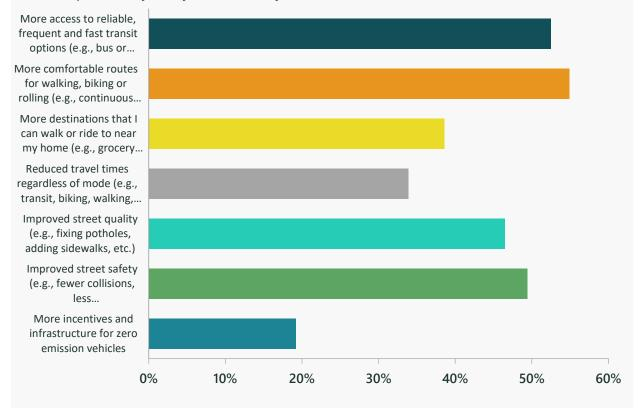


5. Transportation Improvements

Of the following, which three (3) transportation-related improvements are the most important to you in your community?

CHOICE	TOTAL	% of Q5 RESPONSES
More access to reliable, frequent and fast transit options (e.g., bus or bus rapid transit, rail, shuttle, etc.)	1,830	52.48%
More comfortable routes for walking, biking or rolling (e.g., continuous sidewalks, crosswalks, curb extensions, street	1,914	54.89%
More destinations that I can walk or ride to near my home (e.g., grocery stores, restaurants, shops, etc.)	1,346	38.60%
Reduced travel times regardless of mode (e.g., transit, biking, walking, etc.)	1,182	33.90%
Improved street quality (e.g., fixing potholes, adding sidewalks, etc.)	1,622	46.52%
Improved street safety (e.g., fewer collisions, less pedestrian/bicyclist injuries, slower traffic speeds, etc.)	1,724	49.44%
More incentives and infrastructure for zero emission vehicles	671	19.24%
TOTAL Q5 RESPONDENTS	3,487	

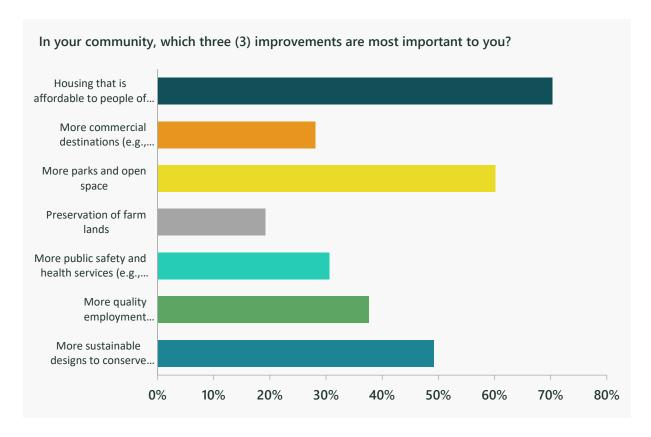
Of the following, which three (3) transportation-related improvements are the most important to you in your community?



6. Land Use and Development

In your community, which three (3) improvements are most important to you?

CHOICE	TOTAL	% of Q6 RESPONSES
Housing that is affordable to people of all income levels	2,460	70.35%
More commercial destinations (e.g., restaurants, shops, and grocers)	983	28.11%
More parks and open space	2,104	60.17%
Preservation of farm lands	671	19.19%
More public safety and health services (e.g., fire, police, hospital)	1,070	30.60%
More quality employment opportunities closer to home	1,315	37.60%
More sustainable designs to conserve water and energy in residential and public spaces	1,722	49.24%
TOTAL Q6 RESPONDENTS	3,497	

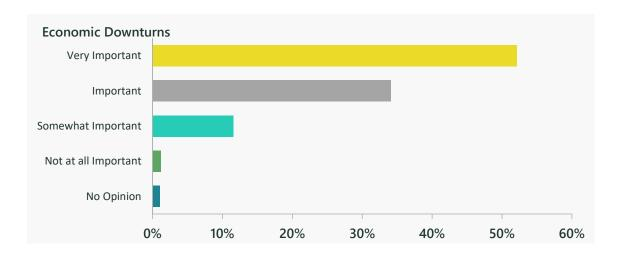


7. Resilience

Resilience: Our region needs to be resilient to shocks or stressors like climate change, pandemics and natural disasters. Please indicate the importance of preparing for and being resilient to the following in your community:

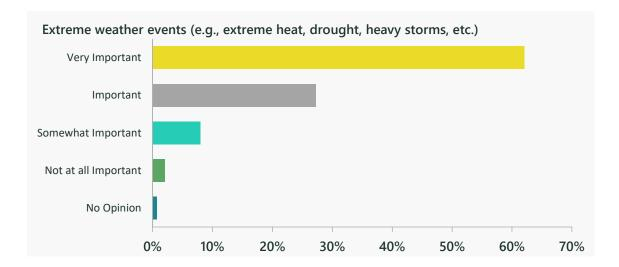
a. Economic Downturns

CHOICE	TOTAL	% of Q7.a RESPONSES
Very Important	1,669	52.12%
Important	1,091	34.07%
Somewhat important	371	11.59%
Not at all important	38	1.19%
No opinion	33	1.03%
TOTAL Q7.a RESPONDENTS	3,202	



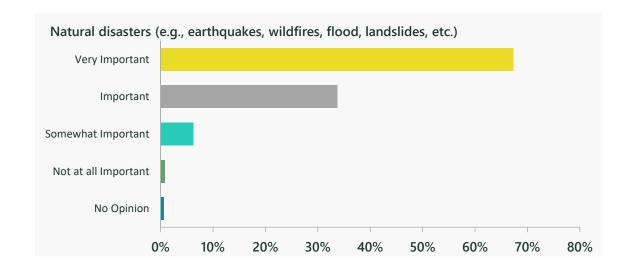
b. Extreme weather events (e.g., extreme heat, drought, heavy storms, etc.)

CHOICE	TOTAL	% of Q7.b RESPONSES
Very Important	2,133	62.04%
Important	937	27.25%
Somewhat important	275	8.00%
Not at all important	70	2.04%
No opinion	23	0.67%
TOTAL Q7.b RESPONDENTS	3,438	



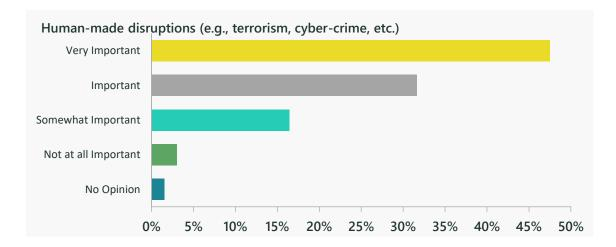
c. Natural disasters (e.g., earthquakes, wildfire, flood, landslides, etc.)

CHOICE	TOTAL	% of Q7.c RESPONSES
Very Important	2,318	67.29%
Important	1,161	33.70%
Somewhat important	215	6.24%
Not at all important	28	0.81%
No opinion	23	0.67%
TOTAL Q7.c RESPONDENTS	3,445	



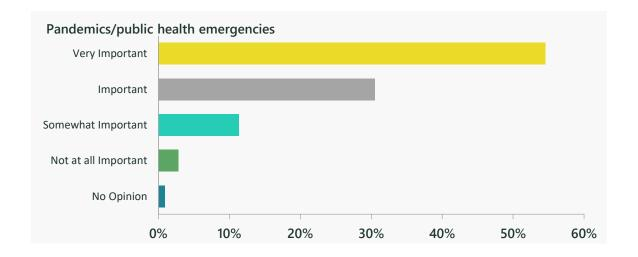
d. Human-made disruptions (e.g., terrorism, crime, etc.)

CHOICE	TOTAL	% of Q7.d RESPONSES
Very Important	1,623	47.47%
Important	1,081	31.62%
Somewhat important	561	16.41%
Not at all important	102	2.98%
No opinion	52	1.52%
TOTAL Q7.d RESPONDENTS	3,419	



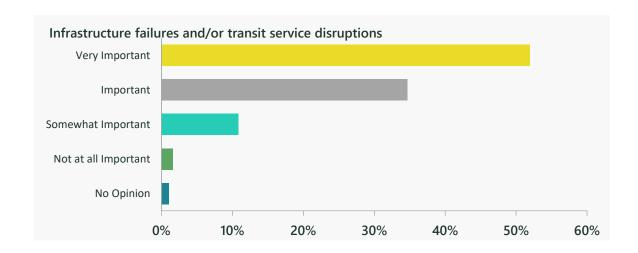
e. Pandemics/public health emergencies

CHOICE	TOTAL	% of Q7.e RESPONSES
Very Important	1,860	54.53%
Important	1,039	30.46%
Somewhat important	387	11.35%
Not at all important	95	2.79%
No opinion	30	0.88%
TOTAL Q7.e RESPONDENTS	3,411	



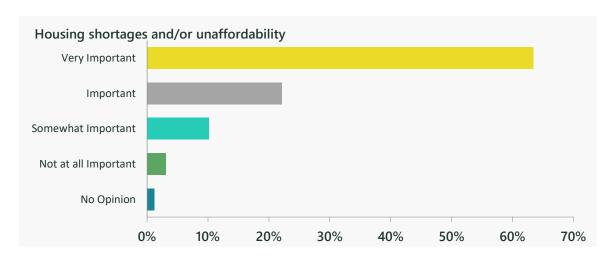
f. Infrastructure failures and/or transit service disruptions

CHOICE	TOTAL	% of Q7.f RESPONSES
Very Important	1,770	51.94%
Important	1,181	34.65%
Somewhat important	368	10.80%
Not at all important	53	1.56%
No opinion	36	1.06%
TOTAL Q7.F RESPONDENTS	3,408	



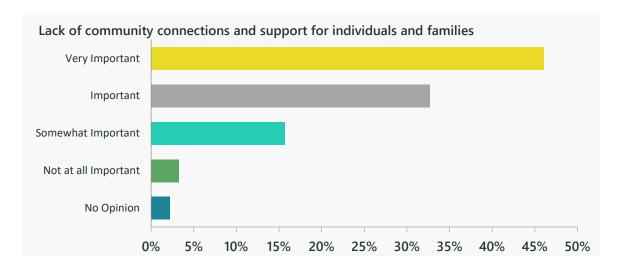
g. Housing shortages and/or unaffordability

CHOICE	TOTAL	% of Q7.g RESPONSES
Very Important	2,167	63.40%
Important	756	22.12%
Somewhat important	347	10.15%
Not at all important	106	3.10%
No opinion	42	1.23%
TOTAL Q7.g RESPONDENTS	3,418	



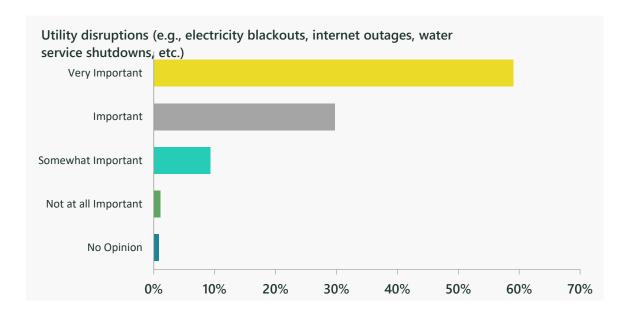
h. Lack of community connections and support for individuals and families

CHOICE	TOTAL	% of Q7.h RESPONSES
Very Important	1,573	46.09%
Important	1,116	32.70%
Somewhat important	<i>536</i>	15.70%
Not at all important	112	3.28%
No opinion	76	2.23%
TOTAL Q7.h RESPONDENTS	3,413	



i. Utility disruptions (e.g., electricity blackouts, internet outages, water service shutdowns, etc.)

CHOICE	TOTAL	% of Q7.i RESPONSES
Very Important	2,019	59.05%
Important	1,016	29.72%
Somewhat important	318	9.30%
Not at all important	37	1.08%
No opinion	29	0.85%
TOTAL Q7.i RESPONDENTS	3,419	

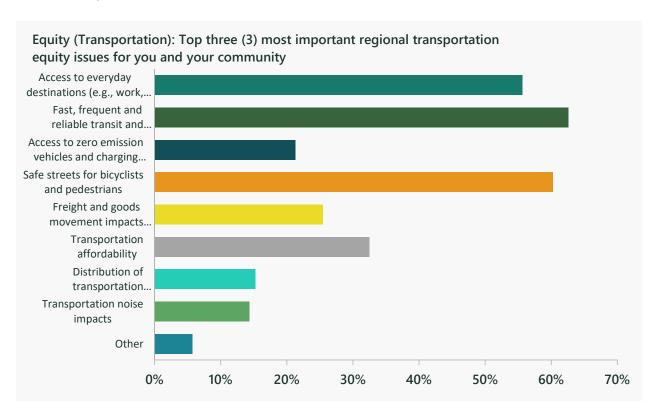


8. Equity (Transportation)

Consider how benefits and burdens of our current transportation system are unevenly distributed to people. What are the top three (3) most important regional transportation equity issues for you and your community?

CHOICE	TOTAL	% of Q8 RESPONSES
Access to everyday destinations (e.g., work, retail, schools, health care and parks)	1,949	55.67%
Fast, frequent and reliable transit and transportation options	2,191	62.58%
Access to zero emission vehicles and charging infrastructure	746	21.31%
Safe streets for bicyclists and pedestrians	2,109	60.24%
Freight and goods movement impacts (pollution, traffic congestion)	891	25.45%
Transportation affordability	1,138	32.50%
Distribution of transportation investments	533	15.22%
Transportation noise impacts	502	14.34%
Other*	200	5.71%
TOTAL Q8 RESPONDENTS	3,501	100.00%

^{*}These figures only indicate the respondents who selected the "Other" option, which may be higher than valid responses.



Open-ended responses to: "Consider how benefits and burdens of our current transportation system are unevenly distributed to people. What are the top three (3) most important regional transportation equity issues for you and your community?

Top responses demonstrated support for improvements with (of 191 usable comments):

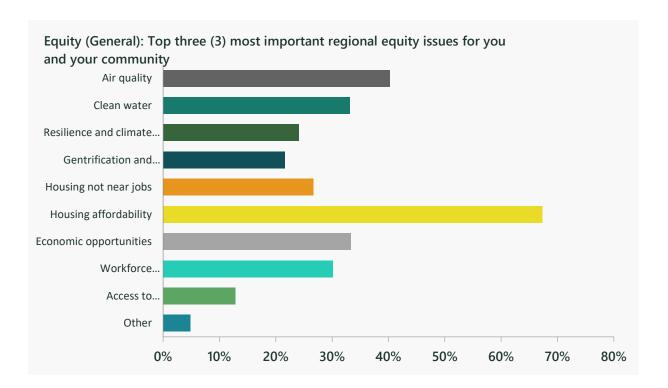
- Public transportation safety (46)
- Transit improvements/frequency/connectivity/reliability (20)
- Road maintenance (14)
- Traffic (10)

9. Equity (General)

Consider how environmental hazards, housing quality and economic opportunities are unevenly distributed across the region's population. What are the top three (3) most important regional equity issues for you and your community?

CHOICE	TOTAL	% of Q9 RESPONSES
Air quality	1,408	40.26%
Clean water	1,158	33.11%
Resilience and climate vulnerability	844	24.13%
Gentrification and displacement	757	21.65%
Housing not near jobs	934	26.71%
Housing affordability	2,353	67.29%
Economic opportunities	1,166	33.34%
Workforce development and pathways to good jobs	1,053	30.11%
Access to broadband/internet	447	12.78%
Other*	168	4.80%
TOTAL Q9 RESPONDENTS	3,497	

^{*}These figures only indicate the respondents who selected the "Other" option, which may be higher than valid responses.



Open-ended response to, "Consider how environmental hazards, housing quality and economic opportunities are unevenly distributed across the region's population. What are the top three (3) most important regional equity issues for you and your community?"

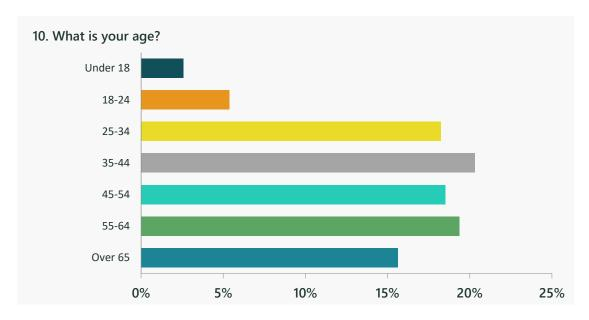
Top responses demonstrated support for improvements with (of 146 usable comments):

- Public safety (15)
- Transit improvements/reliability/frequency/affordability (11)
- Education (7)
- Taxes (7)

Demographic Questions

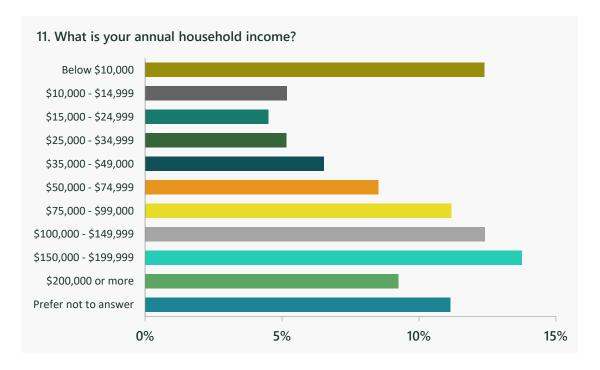
The following questions were designed to help us ensure we are hearing from the diverse populations within our region.

Age



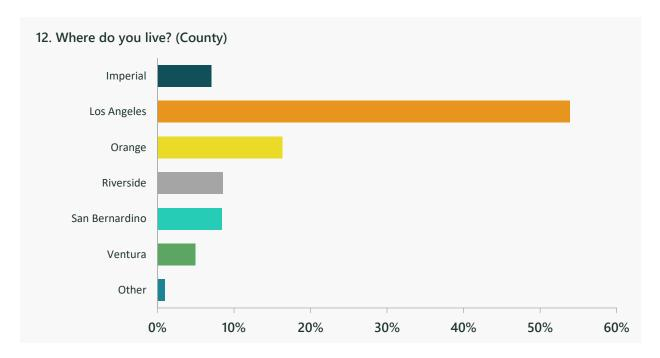
CHOICE	TOTAL	% of Q10 RESPONSES
Under 18	89	2.58%
18-24	185	5.36%
25-34	630	18.25%
35-44	701	20.31%
45-54	639	18.51%
55-64	669	19.38%
Over 65	539	15.61%
TOTAL Q10 RESPONDENTS	3,452	

Household income



CHOICE	TOTAL	% of Q11 RESPONSES
Below \$10,000	423	12.38%
\$10,000 - \$14,999	177	5.18%
\$15,000 - \$24,999	154	4.51%
\$25,000 - \$34,999	176	5.15%
\$35,000 - \$49,000	223	6.53%
\$50,000 - \$74,999	291	8.52%
\$75,000 - \$99,000	382	11.18%
\$100,000 - \$149,999	424	12.41%
\$150,000 - \$199,999	470	13.75%
\$200,000 or more	316	9.25%
Prefer not to answer	381	11.15%
TOTAL Q11 RESPONDENTS	3,417	

Where do you live (County)

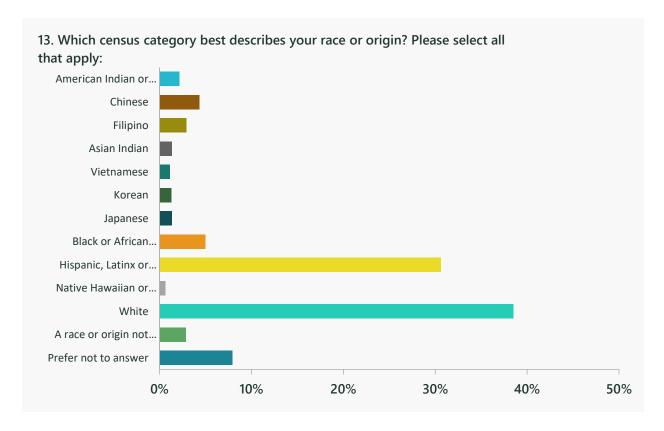


COUNTY	# of RESPONSES	% of Q12 RESPONSES
Imperial	231	7.03%
Los Angeles	1,771	53.86%
Orange	537	16.33%
Riverside	280	8.52%
San Bernardino	276	8.39%
Ventura	162	4.93%
Other	31	0.94%
TOTAL of Q12 RESPONDENTS	3,288*	
% of TOTAL RESPONSES		89.28%

^{*}The total number of respondents to Q12 include all valid and usable responses (i.e., no blanks, incomplete codes, etc.)

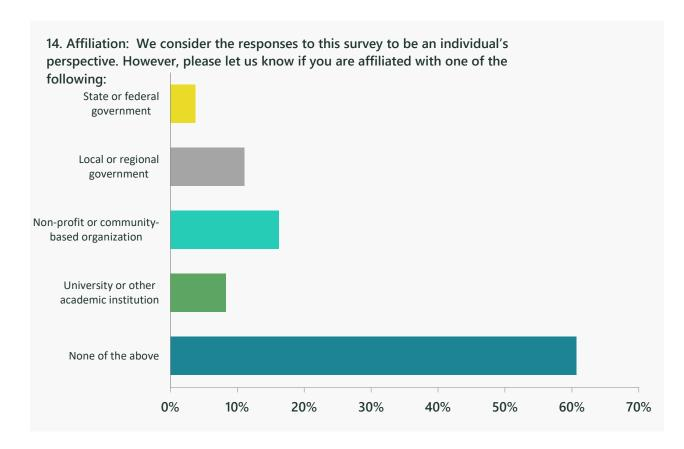
[&]quot;Other" respondents included Kern, Santa Barbara, Monterey, Marin, Trinity, King, Sonoma Counties and Lake and Peninsula Borough.

Race or origin



CHOICE	TOTAL	% of Q13 RESPONSES
American Indian or Alaska Native	81	2.37%
Chinese	162	4.73%
Filipino	109	3.18%
Asian Indian	51	1.49%
Vietnamese	43	1.26%
Korean	49	1.43%
Japanese	51	1.49%
Black or African American	187	5.46%
Hispanic, Latinx or Spanish origin	1,153	33.67%
Native Hawaiian or Other Pacific Islander	24	0.70%
White	1,450	42.35%
A race or origin not listed here	108	3.15%
Prefer not to answer	299	8.73%
TOTAL Q13 RESPONDENTS	3,424	

Affiliation



СНОІСЕ	TOTAL	% of Q14 RESPONSES
State or federal government	127	3.75%
Local or regional government	<i>375</i>	11.08%
Non-profit or community-based organization	548	16.18%
University or other academic institution	282	8.33%
None of the above	2,054	60.66%
TOTAL Q14 RESPONDENTS	3,386	

Connect SoCal 2024: Workshops Summary

Overall Meeting Format

The public workshops were designed as a curated combination of virtual and in-person meetings as both support consistent and ongoing integration throughout the different phases of the process. The virtual meetings were comprised of the very same presentations and interactive exercises as the in-person meetings.

The meeting schedule was structured to allow the workshop team to remain in one area for a more extended amount of time allowing the public to come and go at their convenience throughout the duration of 2 days in some cases. Staff time was better utilized because the schedule was manageable and the accompanying stress and concern over having to be in Victorville on one day and Imperial County the next was virtually eliminated.

For workshop engagement, we developed an interactive, immersive and creative "Connect SoCal Roadshow," positioned as a traveling exhibit that is educational and entertaining.

At each in-person workshop, seven automated slideshow presentations appeared on large format screens, placed throughout the meeting space. Presentations were paired with interactive activities to allow participants to answer questions, write comments or indicate preferences. The virtual meetings comprised of the same presentations and interactive exercises as the in-person meetings adapted for the virtual environment.

To ensure that SB 375 requirements were met, four in-person workshops were held in Los Angeles and Orange Counties, with three meetings held in each of the SCAG Region's counties - Imperial, Riverside, San Bernardino and Ventura. In all, a total of 20 in-person and 7 virtual meetings were hosted.

County	# of Attendee s	Attendees/ Meeting	Date	Time	Meeting Location	
		17	4/11/2023	11 am-1 pm	Dilly loop King Library	
				4-6 pm	Billy Jean King Library	
Los Angeles	41	6	5/11/2023	12-3 pm	Stanley Kleiner Activity Building, Lancaster	
		18	5/25/2023	12-3 pm	SCAG HQ	
		18	4/13/2023	9 am-12 pm	Donat Tile Donas	
San	36			1-3 pm	Depot Tile Room	
Bernardino	30	18	5/8/2023	12-3 pm	Anthony Munoz Community Center, Ontario	
			4/18/2023	12-3pm		
Imperial	19	12		4 -6 pm	El Centro Library	
			4/19/2023	10 am-12 pm		
		14	4/20/2023	12–3 pm	Buena Park Community Center	
Orango	29			4 -6 pm	Ballroom	
Orange	29	15	4/26/2023	12–3 pm	Lagura Hilla Daggartian Conta	
				4 -6 pm	Laguna Hills Recreation Cente	
		8	5/2/2023	12–3 pm	LIC Diverside Balm Desert	
Riverside	12			4 -6 pm	UC Riverside, Palm Desert	
			5/3/2023	9-11am		

		24	5/15/2023	1-3 pm	Ventura County Office of
Ventura	24			4-6 pm	Education
			5/16/2023	9-11 am	
Virtual	14				
Meeting			5/9/2023	10 am-12 pm	Via Zoom
Virtual	4				
Meeting	4		5/10/2023	12-2 pm	Via Zoom
Virtual	8				
Meeting	0		5/17/2023	12-2 pm	Via Zoom
Virtual	9				
Meeting	9		5/18/2023	4-6 pm	Via Zoom
Virtual	9				
Meeting	9		5/22/2023	6-8 pm	Via Zoom
Virtual	1.4				
Meeting	14		5/23/2023	10 am-12 pm	Via Zoom
Virtual	0				
Meeting	8		5/24/2023	6-8 pm	Via Zoom

Each participant was greeted upon entry, asked to sign in and given an overview of each presentation station and accompanying interactive exercise. They were warmly encouraged to visit with one or more of our SCAG representatives if they had questions, as well as take a survey, provided on tablets or written, as they preferred. Surveys were available in paper format in Spanish, Chinese, Korean, Vietnamese and English. A Spanish interpreter, either a SCAG employee or a member of the outreach team was available at each meeting. Other interpretation was available upon advanced request, but we received no requests.

The seven presentation stations could be viewed in order, or as stand alone, depending on preference or level of comfort.

The first station greeted visitors with an animated video introducing Connect SoCal 2024 and giving context and background as to how and why the Connect SoCal effort was important and ways people could engage and provide feedback.

Station two reviewed the challenges we heard during the last cycle, as well as those we are facing now and how we can meet those challenges to make the region better. An interactive board provided each viewer with the space and the opportunity to share their concerns and ideas.

Station three examined equity and resilience and how SCAG views racial equity and resiliency in the region's future. Participants were asked to consider what could be done to make the region more equitable, examine the SCAG-established equity criteria and make suggestions as to how it could be improved. The last question asked was for their ideas as to how we can make our region more resilient written on post-it notes and placed on the board.

Stations four through seven addressed the four basic components of the plan: Community, Mobility, Economy and Environment. Each station offered options for participants to share their preferences on ideas to improve each facet presented, as well as comment on potential strategies to address issues and concerns.

A combined 227 stakeholders attended the in-person and virtual workshops, leaving a total of 2,482 comments.

In-Person Attendees	161	Written Comments	1,397
Virtual Meeting Attendees	66	Dot Board Comments	1,085
Combined Total of Attendees	227	Total Comments	2,482

What we heard in the SCAG Region

The following summaries are responses that SCAG received on a series of interactive poster boards that were presented alongside related content and background material. The results presented are a summarized statement for the most common responses received. For a full documentation of all comments received by SCAG during the Spring 2023 outreach and engagement period, please see the Connect SoCal Drafts & Documents webpage at https://scag.ca.gov/drafts-documents.

What challenges do you face today?

Housing affordability
Climate change impacts like sea level rise and
wildfires
Traffic congestion and long commutes
Not safe to walk or bike
Homelessness

How might we make the future better?

More affordable housing
More community involvement and leadership
in decision making
Better transit with additional routes and more
frequent, reliable service
Make it safer to walk and bike, both through
infrastructure and education
Improved land use such as more mixed use,
jobs/housing balance and integration with
transportation

How can we make the region more equitable?

More affordable housing, especially for very
low income
Access to education and job training
More inclusive public meetings, at accessible
locations and times
More community spaces like parks and indoor
playgrounds
Reduce car dependence by providing
alternatives like free, reliable transit

Additional Criteria that SCAG should consider for equity analysis¹:

Environmentally burdened, like disadvantaged
communities
Farm Workers
LGBTQ+ community
Low and middle income
Indigenous and Native people
Youth coming out of foster care
Homeless
Veterans

How can we make our region more resilient?

Better emergency preparedness including floods, fires,
earthquakes but also pandemics and climate change
Stronger economy, with support for small businesses
and high paying jobs
More educational opportunities, including higher
education and vocational training
More housing, especially near jobs
More options for travelling without a car, such as
walking, biking, transit

What Economic Challenges do you see in the future?

High housing costs and lack of affordable housing
Persistent income inequality and lack of high paying jobs
Artificial intelligence, robotics and automation displacing
workers
High education costs and lack of training as barrier to a
skilled work force

How can we ensure that benefits of the growing economy are accessible to all?

Quality education for children and adults
Improve community leadership in problem solving
Housing for all and ability to live close to work

¹ This is in addition to the current equity analysis criteria: low income households, people of color, vulnerable ages, people with disabilities, people with limited English proficiency, limited vehicle and transit access, people without a high school diploma, single parent households and housing cost burdened households.

For the following questions, the numbered black and white icons indicate top responses by county when they do not align with the overall top response.

1 Ventura County; 2 Imperial County; 3 Orange County; 4 Riverside County 5 Los Angeles 6 San Bernardino

It's 2050. What do you want your community to look like?

Response	Total Votes	
Housing that is Affordable to people of all Income Levels	606	
Better Jobs Closer to Home	53 0 6	
More Parks and Open Space and Preservation of Farm Lands		
More commercial Destinations	31 2	
More public safety and health services	272	

It's 2050. How do you want to get around in your community?

Response	Total Votes
More access to transit options?	55
Improved Street Safety?	39
More comfortable routes for walking, biking, rolling?	38
Improved Street Quality?	386
More Incentives and Infrastructure for Zero Emission Vehicles?	372
More Destinations that can be reached by walking, biking or rolling?	34
Reduced Travel Times Regardless of Mode?	24

It's 2050. Have we done enough to ensure the region remains vibrant and healthy? Which are the most important to do in the next 1-5 years to reduce the region's impact on climate?

Response	Total Votes
Increase Jobs and Housing Near Transit and Within Existing Communities	37

Avoid Growth in Areas at Risk of Wildfires, Sea Level Rise, Flooding, Landslides and Other Natural Disasters	34 0 3
Improve Pedestrian Infrastructure, Including Adding Trees and Vegetation Near Sidewalks	33 2 4
Protect and Maintain Natural and Agricultural Lands	32
Conserve Natural Lands, Parks, Open Spaces and Areas Where Wildlife Thrives	29
Expand Incentives and Infrastructure for Clean Vehicles, such as Rebates and Chargers	29
Reduce Urban Heat Island Effect by Enhancing the Urban Tree Canopy	27
Encourage Future Developments to be Built within Existing Urban and Suburban Areas	25
To Reduce our Regional Risk from Climate Hazards - which are most important to tackle in the next one to five years: Ensure Preservation and Resilience of the Transportation System	25
Improve Bicycle Networks	22
Provide Shade Near Bus Stops and Rail Stations	224
Retrofit Existing Buildings to withstand climate hazards	14
Expand Bikeshare, Carshare and Vanpool Programs	9
Adapt to Sea Level Rise by Protecting Shoreline Communities	8



Ventura County, May 15-16



The Tile Depot, San Bernardino



Interactive Board, Ontario



Los Angeles, SCAG HQ

Promotional Video





Outreach Activities

SCAG

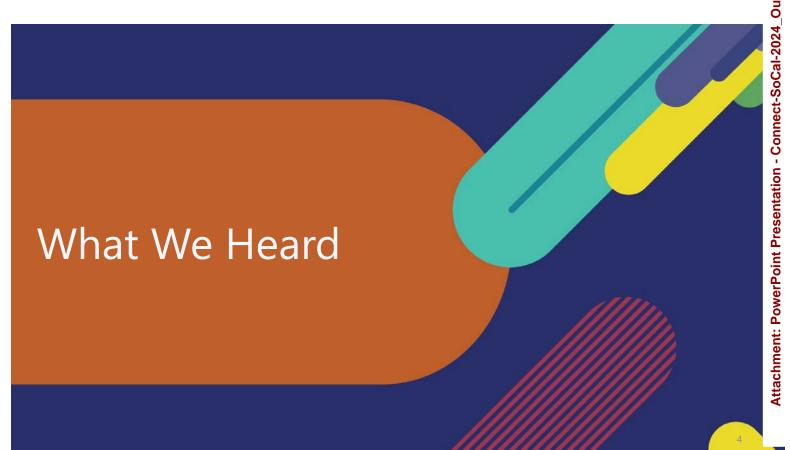
- 20 in-person workshops
- 7 virtual workshops
- 20 Pop-Up and Street Team Engagements
- 15 Community Partners
- Regionwide advertising campaign
- Reulting in over 3,600 surveys collected











What We Heard: Survey



When you think about the **challenges** our region faces, please choose (3) that are most important to you.

Shortage of affordable and diverse housing options (51%)

Limited reliable travel options besides driving to everyday destinations (37%)

Climate change impacts (33%)

What We Heard: Survey



When you **envision our region in 2050**, which three (3) choices best describes what you'd like to see?

Healthy for all people to live in (53%)

Prosperous, with economic opportunity for all residents (46%)

Safe for all modes of travel (39%)



What We Heard: Community Partnerships



Limited transportation options and the housing affordability affect quality of life, particularly in historically disinvested areas. Infrastructure improvements should be coupled with direct benefits and protections for residents/small businesses at risk of displacement.

Desire for continued engagement with community partners on Connect SoCal implementation including updates on strategies and performance metrics.

Next Steps



Policy Development Framework

Updated Vision and Goals based on public input



Connect SoCal 2024 Development

Feedback incorporated into draft strategies and technical reports



Draft Connect SoCal 2024

Anticipated release in October 2023



Questions? Comments?

FOR MORE INFORMATION, PLEASE VISIT SCAG.CA.GOV/CONNECT-SOCAL







To:

AGENDA ITEM 9

REPORT

Southern California Association of Governments

July 6, 2023

Community Economic & Human Development Committee (CEHD)

Energy & Environment Committee (EEC)

Transportation Committee (TC)

Regional Council (RC)

From: Michael Gainor, Senior Regional Planner

(213) 236-1822, gainor@scag.ca.gov

Subject: Draft Connect SoCal 2024 Performance Measures

Kome Ajise

EXECUTIVE DIRECTOR'S

APPROVAL

RECOMMENDED ACTION FOR EEC:

Information Only - No Action Required

RECOMMENDED ACTION FOR CEHD, TC AND RC:

Receive and File

STRATEGIC PLAN:

This item supports the following Strategic Plan Goal 2: Advance Southern California's policy interests and planning priorities through regional, statewide, and national engagement and advocacy.

EXECUTIVE SUMMARY:

Monitoring the performance of regional investments and strategies has long been employed by SCAG for evaluating progress being made toward meeting the regional goals outlined in the Regional Transportation Plan (RTP) and to assess the overall efficiency of the plan toward achieving those goals over time. The recent development of new data resources and emergence of new technologies, along with the establishment of federal performance-based transportation assessment and reporting requirements, has elevated performance monitoring in the regional planning process to an even greater significance.

In response to these changing circumstances, the performance monitoring program to support the development and implementation of Connect SoCal 2024 will feature some revisions from how the process has been conducted in previous Plan cycles, while maintaining its foundational purpose of serving as a compass to guide achievement of the regional vision promoted by Connect SoCal. The Connect SoCal 2024 performance monitoring program will also integrate federal transportation system performance management and Environmental Justice measures, as well as metrics specific to federal transportation conformity reporting requirements. Regional



greenhouse gas (GHG) emissions reduction targets established by the California Air Resources Board (ARB) are also monitored through the SCAG regional performance assessment program.

With each new RTP/SCS cycle, SCAG re-evaluates the region's planning priorities and objectives for the next 20 to 25 years and identifies a corresponding set of regional performance goals to guide development of the new plan. In support of Connect SoCal 2024, SCAG opted to reduce the number of overall goals to focus on four high-level regional priority areas, including Mobility, Communities, Environment, and Economy. The four plan goals are intentionally general in nature and the Connect SoCal performance metrics are designed to be supportive of the regional goals, with many of the measures aligning to multiple goals.

BACKGROUND:

CONNECT SOCAL 2024 PERFORMANCE MONITORING

The Connect SoCal 2024 performance measures are the result of an extensive process of engagement and outreach conducted through the various Connect SoCal working groups. Performance monitoring is a foundational element of the RTP/SCS and must be informed by various perspectives and expertise offered through the working groups, regional partners, and subject matter experts. The Connect SoCal performance monitoring program includes two primary elements, including the assessment of plan performance based on a 'build' vs 'no-build' scenario performance assessment; and the ongoing monitoring of regional performance over time. Connect SoCal also includes an extensive equity analysis (previously the environmental justice analysis) which is supported by an additional set of performance measures that are used in the plan assessment process. This report will be limited to a presentation of the modeled Connect SoCal plan performance assessment measures and the on-going regional monitoring measures.

CONNECT SOCAL 2024 GOALS

The Connect SoCal performance measures are organized around the four high-level regional goals that guide development of the plan. The four Connect SoCal 2024 goals include 'Mobility', 'Communities', 'Environment', and 'Economy' and are presented in Attachment 1 of this report. Each of the measures established for the plan performance assessment and the on-going regional performance monitoring programs are correlated with at least one of the plan goals, as indicated in the second column of the tables provided in Attachment 2 (Draft Connect SoCal 2024 Performance Assessment Measures) and Attachment 3 (Draft Connect SoCal 2024 On-Going Performance Monitoring Measures). The measures are intended as specific, quantifiable metrics to assess progress that has been, or may be, achieved through implementation of the Connect SoCal relative to the plan goals. For purposes of simplicity and presentational clarity, each of the performance measures are linked to only one of the four plan goals. However, many of the performance metrics serve multiple goals.

Connect SoCal Goal 1: Mobility





The Connect SoCal 'Mobility' goal supports the SCAG objective for building and maintaining a robust multimodal regional transportation network. The 'Mobility' goal is supportive of regional investments focused on the development, maintenance, and operation of transportation infrastructure that is well coordinated, resilient, and improves safety and air quality. Achievement of regional mobility objectives would ensure that reliable, accessible, affordable, and sustainable travel options are readily available to everyone, while enhancing equity in access to high-quality multimodal transportation investments and benefits.

The plan assessment performance measures associated with the Connect SoCal 'Mobility' goal include average travel time; access to regional job centers and to other major destinations; average trip distance; travel mode share; person hours of delay and truck delay by facility type; person delay per capita; transit boardings per capita; and travel time distribution by mode. Ongoing regional performance monitoring 'Mobility' measures include average travel time; work trip mode share; transit boardings and seat utilization; active transportation mode share; National Highway System (NHS) travel time reliability; peak hour excessive delay; NHS pavement and bridge condition; highway and transit system safety; and transit asset management.

Connect SoCal Goal 2: Communities

The Connect SoCal 2024 'Communities' goal promotes the development of connected and sustainable communities that are livable and thriving. The SCAG region includes a wide diversity of communities in urban, suburban, and rural settings with different needs and priorities relative to mobility, housing, and accessibility. However, all communities are strengthened through increasing transportation mode options, reducing travel distances, and providing affordable housing opportunities.

The plan assessment performance measures directly supportive of the 'Communities' goal include the share of regional household growth occurring within designated Priority Development Areas (PDAs); accessibility to parks; share of trips that are less than three miles; public health incidence and costs attributable to physical activity and air pollution. On-going regional performance monitoring 'Communities' measures include share of households near high volume roadways; housing cost burden; share of regional housing vulnerable to environmental impacts; Accessory Dwelling Unit (ADU) development; and percent of residents within a one-half mile walk to open space.

Connect SoCal Goal 3: Environment

The Connect SoCal 2024 'Environment' goal seeks to ensure that the SCAG region remains an environmentally sustainable place to sustain a healthful lifestyle for today's residents and for those of the future. A sustainable environment promotes development of communities that are resilient, and able to effectively mitigate, adapt to, and respond to environmental stressors and disruptions, including climate change. Connect SoCal environmental policies seek to improve the integration and





coordination of regional land use and transportation planning activities to improve regional air quality, reduce greenhouse gas emissions, enable more sustainable use of energy and water, and conserve the unique natural resources of the SCAG region.

The plan assessment measures most directly associated with the Connect SoCal 'Environment' goal include vehicle miles traveled (VMT) per capita; greenhouse gas emission reductions; acreage of greenfield and rural lands converted to urban use; share of Williamson Act acreage impacted by urbanization; criteria air pollutant emissions; and energy and water consumption. On-going performance monitoring measures supportive of the 'Environment' goal include VMT per capita; share of residents in climate risk areas; urban heat island reduction strategies; air quality by air basin; and habitat connectivity and nature-based mitigation programs.

Connect SoCal Goal 4: Economy

The Connect SoCal 'Economy' goal promotes development of a sustainable, efficient, and productive regional economic environment that provides opportunities for all residents. Connect SoCal 2024 advances this objective through a variety of policy priorities including the provision of a resilient and efficient goods movement system that supports economic vitality, clean air attainment, and quality of life for communities in the SCAG region. Two specific outcomes relative to the development of a sustainable and productive economic environment include development of new employment opportunities, specifically those generated directly by Connect SoCal transportation system investments. The Connect SoCal comprehensive program of projects and policies will also generate new employment opportunities indirectly by creating the foundation for the improved economic competitiveness of the SCAG region within the global economy.

Plan assessment performance measures supportive of the 'Economy' goal include the number of new jobs added to the regional economy directly and indirectly due to Connect SoCal 2024 transportation system improvements; the investment benefit/cost ratio, which is a calculated ratio of monetized regional benefits provided through the Connect SoCal program of projects relative to the total cost of the plan's transportation system investments; and the share of regional employment growth occurring within designated PDAs. On-going regional monitoring 'Economy' measures include the share of Interstate mileage that provide reliable truck travel times; total number of regional jobs; and the regional unemployment rate.

PLAN PERFORMANCE ASSESSMENT MEASURES

The performance assessment process for Connect SoCal 2024 provides a means for determining how well the comprehensive program of investments and strategies featured in the regional plan may be expected to perform relative to the overall goals identified in Connect SoCal. To quantify this assessment process, a set of quantitative metrics are established to evaluate plan performance under several standard sets of planning assumptions. These assumptions are input into SCAG models to project future (2050) regional performance relative to each modeled scenario. The



scenarios are assessed based on performance observed in a comparative 'Base Year', which represents existing regional conditions at the time the current Plan was adopted. For Connect SoCal 2024, the Base Year will be 2019 since that was the most recent year for which observed regional performance data was available when Connect SoCal 2020 was adopted in April 2020.

The first set of modeling assumptions, referred to as the 'Baseline' projection, forecasts regional conditions as would be expected in the year 2050 if the transportation system investments included in Connect SoCal 2024 are not implemented. Since it assumes the continuation of existing conditions without the intervention of 2024 Plan investments, the 'Baseline' projection may also be referred to as the 'No-Build' scenario. A third set of regional planning parameters are modeled to generate the 'Plan' scenario, which projects regional conditions in 2050 with the assumption that the program of regional multimodal transportation system improvement projects and strategies identified in Connect SoCal 2024 are fully implemented.

The expectation in this process is that the 'Plan' forecast will produce results that trend toward achievement of the plan's goals relative to the 'Base Year' (2019) and will present significantly better results than those forecast for the 'Baseline', reflecting the effectiveness of Connect SoCal 2024 programs and investments in making progress toward the regional goals. The draft list of performance measures to be used to assess performance of Connect SoCal 2024 is provided in Attachment 1 of this report.

ON-GOING REGIONAL PERFORMANCE MONITORING

In addition to the performance measures used to forecast performance of the Plan under various sets of modeled regional planning assumptions, SCAG also develops a separate, complementary, set of performance metrics to monitor and quantify progress being made over time toward achieving the regional goals identified in Connect SoCal 2024. The monitoring of regional performance trends over time is key to understanding which projects, programs, and strategies are proving successful in meeting specific regional goals and which ones may require modification or reconsideration. Ultimately, progress toward achieving SCAG's regional objectives is made through implementation of the Plan at the local level. The development of a carefully calibrated on-going monitoring program serves to guide and support future regional and local planning efforts and investment options. The draft list of on-going regional performance measures is featured in Attachment 2 to this report.

REGULATORY COMPLIANCE

The draft Connect SoCal 2024 performance monitoring program also takes into full account federal and state performance objectives and requirements including the following elements:

Transportation Air Quality Conformity



The Connect SoCal plan evaluation process includes measures specific to the federally mandated regional transportation conformity analysis to ensure that the Plan is consistent with, or 'conforms' to, the goals and objectives of the applicable air quality implementation plans for meeting National Ambient Air Quality Standards (NAAQS) in the SCAG region. These air quality measures are used to demonstrate that implementation of the Plan will not create any new violations of federal air quality standards, worsen existing violations, or delay timely attainment of federal air quality standards.

Federal Transportation Performance Management

Through federal transportation authorization legislation and subsequent rulemaking, transportation system performance management became a national program. While the federal performance monitoring and reporting process is focused primarily on highway system performance and is distinct from the regionally focused process used to evaluate and monitor Connect SoCal, SCAG has integrated the federal performance measures into the Plan's on-going regional performance monitoring program. In addition, SCAG is required to incorporate, within each update of the regional RTP/SCS, a report presenting the federal transportation management measures, the associated performance targets established for the SCAG region, and a description of progress that has been made over time toward achieving the regional targets.

Equity Analysis

An essential element of the equity focus of Connect SoCal 2024 is the conduct of a comprehensive equity analysis in the performance assessment of the Plan. The Connect SoCal performance evaluation process includes an extensive equity analysis, featuring a distinct set of performance measures specific to regional social equity considerations. The Connect SoCal equity performance measures seek to identify any potential disparate impacts or burdens the plan may impose on historically marginalized communities and communities most susceptible to equity impacts in the SCAG region.

Connect SoCal 2024 integrates the concept of equity throughout its development and within its content. Focusing on equity as a core value to be integrated within the fabric of Connect SoCal 2024 will produce a Plan informed by many voices, ensuring the vision to which it aspires truly represents the diversity that defines the SCAG region. While many of the proposed Connect SoCal 2024 performance measures described in this report are relevant to regional equity, the metrics defined specifically for the plan's comprehensive equity analysis are not included within the scope of this report.

Regional Greenhouse Gas (GHG) Emission Reduction Targets

In addition to ensuring full compliance with the federal requirements described above, SCAG is also required to meet state requirements for meeting regional GHG emission reduction targets. Specifically, SCAG is required to demonstrate that the adopted Connect SoCal, once implemented,





would achieve the 2035 regional GHG emission reduction target established by the California Air Resources Board (ARB). For the SCAG region, ARB set a target of a 19 percent reduction in per capita GHG emissions by 2035, relative to GHG emission levels recorded in 2005.

CONNECT SOCAL 2024 PERFORMANCE MEASURES OUTREACH

The performance measures developed in support of Connect SoCal 2024 presented in this report are the result of an extensive process of engagement and outreach conducted through the various Connect SoCal Regional Planning Working Groups, Technical Working Group, and SCAG interdepartmental coordination. The performance measures were also informed by stakeholder feedback provided through the SCAG Local Data Exchange (LDX) survey and by comments received during the various public outreach events held in support of Connect SoCal.

The survey results indicated that availability of affordable housing, viable transportation options to single occupancy vehicle travel, and climate change are three of the highest priority issues facing the SCAG region. Regarding housing, when presented with seven options, nearly 70 percent of survey respondents selected availability of affordable housing as one of the most important equity issues in the region. The need for more and better travel alternatives to the single passenger motor vehicle is highlighted with more than 30 percent of respondents reporting that they did not have access to reliable and convenient travel options, and 64 percent indicating that they would use public transit if they lived near a transit station. The importance for developing an effective response to the challenges presented by climate change is affirmed with 89 percent of survey respondents indicating that resilience to extreme weather events is an important priority for the region. The Connect SoCal 2024 performance monitoring program has been equipped to better respond to these challenges through greater focus on measures related to housing, accessibility, and resilience.

A series of four polls were administered at the Connect SoCal 2024 public outreach events, with participants asked to select their top three choices among six or seven options presented. For the first poll, participants were asked to select the best solutions for improving their community. By a wide margin, affordable housing was the top selection at all of the outreach events, with about 95 percent of participants selecting that option among their top three choices. The availability of good job opportunities near home was the second most popular selection (79 percent) followed by the availability of parks and open space (76 percent). The second poll asked what type of transportation improvements would most benefit the travel experience in their community in the year 2050. Reposes for this question were more diverse, with high quality transit service being the top response at 73 percent, followed by the provision of more bicycle and pedestrian accessible destinations and route improvements. The third poll asked respondents to select their top three choices for reducing the impact of climate change over the next five years. Two options were selected by a significant majority of participants, including the conservation of natural lands and open space (67.5 percent), and transit accessible jobs and housing (63.5 percent). The fourth poll





question asked respondents to select their top three options for reducing regional risk of climaterelated hazards over the next five years. With the most prevalent selection was to avoid new development in areas that are at high risk of wildfire, sea level rise, and flooding, with 83 percent of participants selecting that option. Protection of natural lands (65.5 percent) and reducing the impact of the urban heat island effect (52 percent) were the second and third most frequently selected options.

The Connect SoCal performance monitoring framework represents the full range of regional planning policy priorities as informed through the various outreach efforts. The performance measures presented in this report will serve to guide the assessment of Connect SoCal 2024 and the on-going monitoring of regional performance over time. The proposed measures are being presented in draft form in this report, and staff are seeking the input, feedback, and counsel of this Committee as development of Connect SoCal 2024 continues to move forward.

FISCAL IMPACT:

Work associated with this item is included in the Fiscal Year 23/24 Overall Work Program (310.4874.04: Connect SoCal Performance Measurement & Monitoring).

ATTACHMENT(S):

- 1. Connect SoCal 2024 Goals
- 2. Connect SoCal 2024 Plan Performance Measures
- 3. Connect SoCal 2024 On-going Performance Monitoring Measures
- 4. PowerPoint Presentation Connect SoCal 2024 Performance Measures

Connect SoCal 2024 Goals

Goal	Vision	Objectives
		Support investments and programs that are well-maintained and operated, coordinated, and resilient, and result in improved safety and air quality.
transportation network		Ensure reliable, accessible, affordable, and quality travel options while striving to enhance equity in transportation resources offered in underserved communities.
		Plan for people of all ages, abilities, and backgrounds.
		Reinforce vibrant, human-centered communities in urban, suburban, and rural settings to increase mobility options and reduce travel distances.
Communities	Develop, connect, and sustain communities that are livable and thriving.	Produce and preserve a diversity of housing types to improve affordability, accessibility, and choices for all.
iivable and timving.	J	Foster inclusive communities free from barriers that restrict access to opportunity, and actively seek to reduce racial and economic disparities.
	Create a healthy region for the	Develop communities that are resilient and can mitigate, adapt to, and respond to chronic and acute stressors and disruptions, such as climate change.
Environment	people of today and tomorrow.	Integrate the region's development pattern and transportation network to improve air quality, reduce greenhouse gas emissions, and enable more sustainable use of energy and water.
		Conserve and restore the region's natural and agricultural resources.
	Support a sustainable,	Provide physical and digital infrastructure to improve access to education, vocational training, jobs, financial systems, and foster the growth of small business in underserved communities.
Economy	efficient, and productive regional economic environment that provides	Advance a resilient and efficient goods movement system that supports the economic vitality of the region, attainment of clean air, and quality of life for our communities.
opportunities for all.		Improve regional multimodal transportation system infrastructure and efficiency to enhance the region's global economic competitiveness.

Connect SoCal 2024 Plan Assessment Performance Measures

Performance Measure	Connect SoCal Goal	Description
Access to Jobs	Mobility	Share of regional employment centers accessible during peak travel periods.
Major Destination Accessibility	Mobility	Share of major destinations accessible within 30 minutes by automobile or 45 minutes by transit.
Average Trip Distance	Mobility	Average distance traveled for work & for all trips, including trip lengths ten miles or less & 25 miles or less.
Travel Mode Share	Mobility	Share of total work trips & all trips by travel mode: auto, transit, non-motorized, & other.
Person Hours of Delay by Facility Type	Mobility	Excess travel time resulting from the difference between a reference speed & actual speed (mixed flow, HOV, & arterials).
Person-Delay per capita	Mobility	Daily amount of delay experienced per capita due to traffic congestion.
Truck Delay by Facility Type	Mobility	Excess heavy duty truck travel time based on difference between reference speed & actual speed (highways/arterials).
Average Travel Time	Mobility	Average travel time by mode: single occupancy vehicle (SOV), high-occupancy vehicle (HOV). walk, bike, & transit.
Travel Time Distribution by Mode	Mobility	Travel time distribution by mode: single occupancy vehicle (SOV), high-occupancy vehicle (HOV), & transit.
Transit Boardings per capita	Mobility	Number of annual transit boardings per capita.
Percent of Trips Less than 3 Miles	Communities	Share of work & non-work trips less than 3 miles in length.
Share of Household Growth in PDAs	Communities	Percent of total regional households located within Priority Development Areas (PDAs).
Physical Activity-Related Public Health Incidence & Costs	Communities	Public health incidences & costs related to lack of physical activity.
Air Pollution-Related Public Health Incidence & Costs	Communities	Public health incidences & costs related to air pollution.
Park Accessibility	Communities	Share of park acreage reachable within 30 minutes by automobile or 45 minutes by transit.
Vehicle Miles Traveled (VMT) per capita	Environment	Daily vehicle miles traveled (VMT) per capita.
Greenhouse Gas (GHG) Emissions	Environment	Percent reduction in GHG emissions per capita (from 2005 levels).
Land Conversion to Urban Purposes	Environment	Total square miles of greenfield & rural lands converted to urban use.
Criteria Air Pollutant Emissions	Environment	ROG, CO, NOx, PM10, & PM2.5 emissions (tons per day).
Energy Consumption	Environment	Energy (electricity, natural gas, vehicle fuel) consumption per capita.
Water Consumption	Environment	Urban water consumption per capita.
New Jobs Due to Transportation System Investments	Economy	Number of new jobs added to regional economy directly related to plan transportation system investments.
New Jobs Due to Improved Economic Competitiveness	Economy	Number of new jobs added to the regional economy due to improved transportation system conditions.
Share of Employment Growth in PDAs	Economy	Percent of total regional employment growth occurring within Priority Development Areas (PDAs).
Transportation System Investment Benefit/Cost Ratio	Economy	Ratio of monetized user & social benefits to transportation system investment costs.

Connect SoCal 2024 On-Going Monitoring Performance Measures

Performance Measure	Connect SoCal Goal	Description
Average Travel Time	Mobility	Average travel time for work & non-work trips by travel mode (SOV, HOV, walk, bike, & transit).
Commute Travel Mode Share	Mobility	Percentage of total work trips by travel mode (SOV, HOV, active transportation, transit, & work from home).
Percent of Reliable Person-Miles Traveled on the NHS	Mobility	Share of total person miles traveled on NHS roadways (Interstate & non-interstate) that produce dependable travel times as compared to expected travel times.
Active Transportation Mode Share	Mobility	Share of trips that use bicycle or pedestrian travel mode.
Annual Hours of Peak Hour Excessive Delay per capita	Mobility	Total annual hours of delay experienced per capita during peak travel periods.
Managed Lanes Utilization	Mobility	High-occupancy toll (HOT) & high occupancy vehicle (HOV) lane utilization.
Local Roads Pavement Condition	Mobility	Local roads pavement condition.
National Highway System (NHS) Bridge Condition	Mobility	Share of total regional NHS bridge deck area in 'Good' & in 'Poor' condition
National Highway System (NHS) Pavement Condition	Mobility	Share of total regional NHS pavement lane miles in 'Good' & in 'Poor' condition.
Number & Rate of Collision-Related Fatalities	Mobility	Total annual number & rate of motor vehicle collision-related fatalities.
Number & Rate of Collision-Related Serious Injuries	Mobility	Total annual number & rate of motor vehicle collision-related serious injuries.
Number of Active Transportation Fatalities & Serious Injuries	Mobility	Total annual number of collision-related bicycle & pedestrian fatalities & serious injuries.
Transit Equipment, Rolling Stock, Infrastructure, & Facility Condition	Mobility	Assessment of regional transit system equipment, rolling stock, infrastructure, & facility condition.
Transit Boardings per Capita	Mobility	Number of annual transit boardings per capita.
Transit Seat Utilization	Mobility	Transit seat capacity utilization during peak demand hour (available seats for all transit types).
Number of Transit System Fatalities, Injuries, Safety Events, & System Reliability	Mobility	Total annual number of transit system fatalities, injuries, & safety events.
Accessory Dwelling Unit (ADU) Development	Communities	Number of ADU units developed within Priority Development Areas (PDAs).
Housing Cost Burden	Communities	Share of median household income expended on housing costs.
Housing Vulnerable to Environmental Impacts	Communities	Percent of housing units constructed in environmental hazard areas (including wildland-urban interface areas).
Asthma Exacerbation	Communities	Share of population already diagnosed with asthma who had asthma related emergency room visit in previous year.
Asthma Incidence	Communities	Share of population in the region who were ever diagnosed with asthma.
Percent of Residents within 1/2 mile Walk to Open Space	Communities	Share of residents living within 1/2 mile walk to parks or open space.
Number of Park Acres per 1,000 Residents	Communities	Number of acres of parks (local, regional, & beach parks) for every 1,000 residents.
Households Located Near High-Volume Roadways	Communities	Share of households located within 500 feet of a freeway or other high-volume roadway.

Connect SoCal 2024 On-Going Monitoring Performance Measures

Performance Measure	Connect SoCal Goal	Description
Vehicle Miles Traveled (VMT) per capita	Environment	Annual VMT generated per capita in the SCAG region.
Percent of Population in Climate Risk Areas	Environment	Share of regional population living in flood hazard, wildfire risk, sea level rise, & extreme heat areas.
Urban Heat Island reduction strategies	Environment	Strategies implemented to reduce urban heat island impacts through development of urban tree canopy.
Air Quality by Air Basin	Environment	Existing air quality condition in the various SCAG region air basins.
Habitat connectivity investments	Environment	Total value of regional investments to enhance habitat connectivity & safety.
Nature-based mitigation programs	Environment	Number of regional nature adaptation strategies & programs.
Williamson Act contract acres impacted	Environment	Percent of Williamson Act contract acreage impacted by urban growth or transportation projects.
Unemployment Rate	Economy	Percentage of labor force not employed.
Employment	Economy	Total number of regional jobs.
Percent of Interstate System Mileage Providing Reliable Truck Travel Time	Economy	Share of total Interstate mileage that produce dependable truck travel times as compared to expected travel times.



Connect SoCal 2024 Draft Performance Measures

Mike Gainor, Senior Regional Planner Thursday, July 6, 2023

WWW.SCAG.CA.GOV

Connect SoCal 2024 Goals

Connect SoCal is guided by four foundational regional goals as we move toward 2050:

Goal	Vision				
Mobility	Build and maintain a robust transportation network.				
Communities	Develop, connect, and sustain communities that are livable and thriving.				
Environment	Create a healthy region for the people of today and tomorrow.				
Economy	Support a sustainable, efficient, and productive regional economic environment that provides opportunities for all.				

Connect SoCal Performance Measures

Types of performance measures to support development & implementation of Connect SoCal



Plan Performance Assessment Measures

- Plan assessment measures evaluate how well the regional transportation system will be expected to perform in 2050 relative to Connect SoCal goals.
- Quantitative measures are identified to evaluate plan performance under several sets of planning assumptions.
- Planning assumptions are input into SCAG models to project future (2050) regional performance relative to each modeled scenario.
- Scenarios based on comparative 'Base Year' representing existing regional conditions in 2019.

Plan Performance Assessment Measures

- The 'Baseline' projection forecasts 2050 regional conditions expected if Connect SoCal 2024 was not implemented.
- The 'Plan' scenario projects regional conditions in 2050 with the assumption that the program of regional multimodal transportation system improvement projects & strategies identified in Connect SoCal 2024 is fully implemented.
- SCAG models generate output relative to the plan measures to provide insight on how Connect SoCal impacts regional performance.

Plan Performance Assessment Measures

Performance Measure	Connect SoCal Goal
Average Trip Distance	Mobility
Average Travel Time	Mobility
Travel Time Distribution by Mode	Mobility
Travel Mode Share	Mobility
Person Hours of Delay by Facility Type	Mobility
Person-Delay per capita	Mobility
Truck Delay by Facility Type	Mobility
Access to Jobs	Mobility
Major Destination Accessibility	Mobility
Transit Boardings per capita	Mobility
Percent of Trips Less than 3 Miles	Communities
Physical Activity-Related Public Health Incidence & Costs	Communities
Air Pollution-Related Public Health Incidence & Costs	Communities
Park Accessibility	Communities
Share of Household Growth in PDAs	Communities

Plan Performance Assessment Measures

Performance Measure	Connect SoCal Goal
Vehicle Miles Traveled (VMT) per capita	Environment
Greenhouse Gas (GHG) Emissions	Environment
Land Conversion to Urban Purposes	Environment
Energy Consumption	Environment
Water Consumption	Environment
Criteria Air Pollutant Emissions *	Environment
New Jobs Due to Transportation System Investments	Economy
New Jobs Due to Improved Economic Competitiveness	Economy
Transportation System Investment Benefit/Cost Ratio	Economy
Share of Employment Growth in PDAs	Economy

* Federal performance measure

On-going Regional Monitoring Measures

- In addition to the plan assessment measures, SCAG develops a separate set of performance metrics to monitor progress being made over time toward achieving Connect SoCal goals.
- The monitoring of regional performance trends over time is key to understanding which investments & strategies are proving successful in meeting specific regional goals.
- An effective on-going monitoring program serves to inform & support future regional & local planning efforts & investments.

On-going Regional Monitoring Measures

- A total of 34 performance measures have been identified for the on-going regional monitoring program, 10 are new for Connect SoCal 2024.
- The on-going measures are correlated to the four Connect SoCal goal areas to ensure that progress toward achievement of regional objectives may be effectively monitored over time.
- The one-to-one correspondence is not exclusive, as many of the performance measures serve multiple regional goals.

On-going Regional Monitoring Measures

- Measures supportive of the Connect SoCal 'Mobility' goal relate to the efficiency of the regional multimodal transportation system for connecting people & freight to desired destinations.
- Mobility performance metrics include transportation infrastructure condition, system safety, multimodal options, & travel time reliability.
- The Mobility outcome is supported by 16 on-going regional performance measures.

On-going Regional Monitoring Measures

Performance Measure	Connect SoCal Goal
Average Travel Time	Mobility
Commute Travel Mode Share	Mobility
Active Transportation Mode Share	Mobility
Local Roads Pavement Condition	Mobility
Transit Boardings per capita	Mobility
Transit Seat Utilization	Mobility
Percent of Reliable Person-Miles Traveled on the NHS *	Mobility
Annual Hours of Peak Hour Excessive Delay per capita *	Mobility
National Highway System (NHS) Bridge Condition *	Mobility
National Highway System (NHS) Pavement Condition *	Mobility
Number & Rate of Collision-Related Fatalities *	Mobility
Number & Rate of Collision-Related Serious Injuries *	Mobility
Number of Active Transportation Fatalities & Serious Injuries *	Mobility
Transit Equipment, Rolling Stock, Infrastructure, & Facility Condition *	Mobility
Transit System Fatalities, Injuries, Safety Events, & System Reliability *	Mobility
Managed Lanes Utilization **	Mobility

- * Federal performance measure
- ** New measure for Connect SoCal 2024

On-going Regional Monitoring Measures

- The 'Communities' goal is supported by on-going performance measures related to housing & public health (8 measures).
- Measures associated with the Connect SoCal 'Environment' goal focus on air quality, climate resilience, & land/habitat preservation (7 measures).
- The 'Economy' goal is supported by measures related to employment opportunities & freight movement (3 measures).

On-going Regional Monitoring Measures

Performance Measure	Connect SoCal Goal
Housing Cost Burden	Communities
Asthma Exacerbation	Communities
Asthma Incidence	Communities
Percent of Residents within 1/2 Mile Walk to Open Space	Communities
Number of Park Acres per 1,000 Residents	Communities
Households Located Near High-Volume Roadways	Communities
Housing Vulnerable to Environmental Impacts **	Communities
Accessory Dwelling Unit (ADU) Development **	Communities
Vehicle Miles Traveled (VMT) per capita	Environment
Air Quality by Air Basin	Environment
Percent of Population in Climate Risk Areas **	Environment
Urban Heat Island Reduction Strategies **	Environment
Habitat Connectivity Investments **	Environment
Nature-based Mitigation Programs **	Environment
Williamson Act Contract Acres Impacted **	Environment
Percent of Interstate Mileage Providing Reliable Truck Travel Time *	Economy
Unemployment Rate **	Economy
Employment **	Economy

- * Federal performance measure
- ** New measure for Connect SoCal 2024

Connect SoCal Performance Measures

THANK YOU!

Mike Gainor Senior Regional Planner gainor@scag.ca.gov