

Green Region Resource Areas Methodology for SCAG's Local Data Exchange (LDX)

July 7, 2022

WWW.SCAG.CA.GOV



Foundations & Frameworks

Data Collection & Policy Development

Outreach & Analysis

Draft Plan & Adoption

COMPLETED

- ✓ Regional & County Forecast
- ✓ Relaunched Working Groups
- ✓ Regional Data Platform Launch

LOCAL DATA EXCHANGE (LDX)

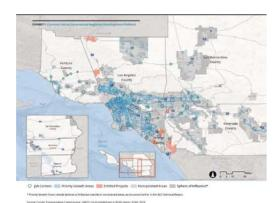
- Soft Launch February 23rd
- Complete Launch May 23rd
- Input Deadline December 2nd

CONNECT SOCAL 2024: DEVELOPMENT UPDATE

-

Objective: Forecasted Regional Development Pattern

"set forth a forecasted development pattern for the region, which, when integrated with the transportation network, and other transportation measures and policies, will reduce the greenhouse gas emissions from automobiles and light trucks to achieve, if there is a feasible way to do so, the greenhouse gas emission reduction targets approved by the state board, and (viii) allow the regional transportation plan to comply with Section 176 of the federal Clean Air Act (42 U.S.C. Sec. 7506)." California Government Code 65080(b)(vii)



Connect SoCal 2020 Forecasted Regional Development Pattern

LDX GETS HERE BY BEING:

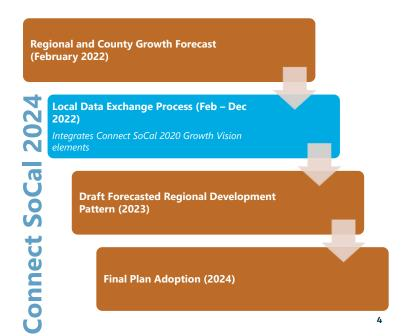
- ✓ Rooted in local planning
- ✓ Steered by a regional vision
- Aligned with state and federal policy



Sample of TAZs in the SCAG region

Objective: Forecasted Regional Development Pattern





SB 375 Resource Areas (Section 65080.01)

- 1) All publicly owned parks and open space
- 2) Open space or habitat areas protected by natural community conservation plans, habitat conservation plans, and other adopted natural resource protection plans
- 3) <u>Habitat for species</u> identified as candidate, fully protected, sensitive, or species of special status by local, state, or federal agencies or protected by the federal Endangered Species Act of 1973, the California Endangered Species Act, or the Native Plan Protection Act
- 4) <u>Lands subject to conservation or agricultural easements</u> for conservation or agricultural purposes by local governments, special districts, or nonprofit 501(c)(3) organizations, areas of the state designated by the State Mining and Geology Board as areas of statewide or regional significance pursuant to Section 2790 of the Public Resources Code, and lands under Williamson Act contracts
- 5) Areas designated for <u>open-space or agricultural uses in adopted open-space elements or agricultural elements</u> of the local general plan or by local ordinance
- **Areas containing biological resources** as described in Appendix G of the CEQA Guidelines that may be significantly affected by the sustainable communities strategy or the alternative planning strategy
- 7) An <u>area subject to flooding</u> where a development project would not, at the time of development in the judgment of the agency, meet the requirements of the National Flood Insurance Program or where the area is subject to more protective provisions of state law or local ordinance.

Connect SoCal 2024: Green Region Resource Areas

- Derived from SB 375 + Connect SoCal 2020 strategies
- Highlight areas where future growth is not encouraged due to sensitivity to natural hazards, biological sensitivities, and resilience to a changing climate
- Layers are consistent with Connect SoCal 2020 Plan but have been updated to reflect the latest & greatest data
- Green Region Resources Areas (GRRAs) consist of 10 topics, spanning three categories:
 - Resilience
 - Habitat
 - Administrative/Working Lands
- Layers have been combined for the purposes of the Preliminary Growth Forecast
- In the LDX materials, GRRA maps consist of 10 topic maps + 4 multi-benefit asset maps

SCAG Data/Map Book and RDP LDX Web Contents

CATEGORY	LAYER NAME	REVIEW TYPE						
Land Use	General Plan	Update/Corrections						
	Zoning	Update/Corrections						
	Existing Land Use	Update/Corrections						
	Specific Plan Land Use	Update/Corrections						
	Key Entitlements	Update/Corrections						
Priority Development	Neighborhood Mobility Areas	Optional						
	Livable Corridors	Optional						
	Job Centers	Optional						
	Housing Trajectory	Update/Corrections and site inventory						
		upload						
	High Quality Transit Areas	Reference Only						
Transportation	Transit Priority Areas	Reference Only						
	Regional Bikeways	Optional						
	Regional Truck Routes	Optional						

Digital versions of these data layers are available to local jurisdictions through their RDP LDX login.

CATEGORY	LAYER NAME	REVIEW TYPE				
	Resilience (Flood areas, coastal inundation, wildfire risk)	Reference Only				
Green Region Resource Areas (SB 375)	Open Space/Habitat (Open space and parks, endangered species and plants, sensitive habitat areas, natural community and habitat conservation plans)	Reference Only				
	Administrative/Working Lands (Tribal nations, military installations, farmlands)	Reference Only				
Geographical Boundaries	City Boundary and Sphere of Influence	Reference Only				
		Reference Only Reference Only				
Growth	nousenoids and employment	Update/ Corrections				
(available May 2022)	households and employment	Update/ Corrections				

Connect SoCal 2024: Green Region Resource Areas Datasets

GRRA Category	GRRA Topic	Underlying Datasets									
Resilience	Flood Areas	FEMA Effective: 100-Year Floodplains, 2017, FEMA									
	Coastal Inundation (Sea Level Rise)	Coastal Storm Modeling System (CoSMoS) for Southern California, v3.0, Phase 2, 2018, USGS									
	Wildfire Risk	Fire Hazard Severity Zones Local Responsibility Areas Maps, 2008, CAL FIRE									
		Fire Hazard Severity Zones State Responsibility Areas Maps, 2007, CAL FIRE									
		Wildland Urban Interface, 2020, CAL FIRE									
Habitat / Open Space	Open Space and Parks	Save Our Agricultural Resources (SOAR), 2017, County of Ventura									
		California Conservation Easement Database (CCED), 2021, Multiple sources									
		California Protected Areas Database (CPAD), 2021, Multiple sources									
	Endangered Species and Plants	California Natural Diversity Database, 2017, CA Department of Fish and Wildlife									
	Sensitive Habitat Areas	National Wetlands Inventory, 2020, US Fish and Wildlife Services									
		2015 Areas of Conservation Emphasis (ACEIIv2), 2015, CA Department of Fish and Wildlife									
		Connect SoCal 2020 Habitat Connectivity Layer, 2020, SCAG; South Coast Missing Linkages (SCM Wildlife Corridors, 2018, Conservation Biology Institute; and California Essential Habitat Connectivity Project, 2010, CA Department of Fish and Wildlife									
	Natural Community and Habitat Conservation Plans	Conservation Plan Boundaries, Habitat Conservation Plans (HCPs) and Natural Community Conservation Plans (NCCPs), 2021, CA Department of Fish and Wildlife									
Administrative/	Tribal Nations	American Indian Reservations / Federally Recognized Tribal Entities, 2021, CalOES									
Working Lands	Military Installations	USA Department of Defense Lands, 2018, US Department of Defense									
	Farmlands	California Important Farmland, Farmland Mapping & Monitoring Program (FMMP), 2018, CA Department of Conservation									

7

Connect SoCal 2024: Green Region Resource Areas (GRRA)

GRRA Topics (10) • 100-Year Flood Plains Resilience • Coastal Inundation (Sea Level Rise) Wildfire Risk **GRRA** Categories Open Space & Parks • Endangered Species & Plants **Habitat** • Sensitive Habitat Areas • Natural Community & Habitat Conservation Plans Tribal Nations **Administrative/** Military Installations **Working Lands** Farmlands

Green Region Resource Areas: Resilience

Resilience 100-Year Flood Plains (Flood Risk) Coastal Inundation (Sea Level Rise) Wildfire Risk

Resilience Multi-Benefit Asset Map



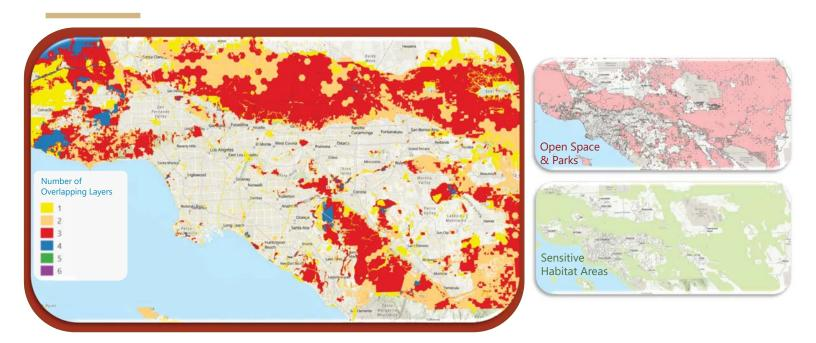
Green Region Resource Areas: Habitat/Open Space





Asterisk (*) indicates layers provided for reference in Data/Map Books, but not factored into Preliminary Growth Forecast.

Habitat/Open Space Multi-Benefit Asset Map



Green Region Resource Areas: Administrative/Working Lands





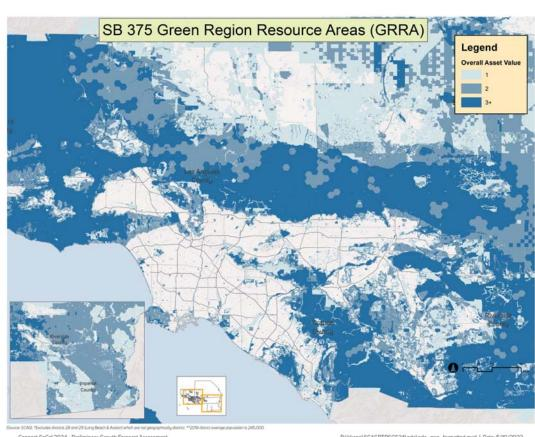
Administrative/Working Lands Space Multi-Benefit Asset Map





Consolidated **Green Region** Resource Areas

- Identifies overlaps of:
 - Flood areas
 - Sea level rise
 - Wildfire risk
 - Open space and parks
 - Sensitive habitat areas
 - Tribal nations
 - Military installations
 - Farmlands

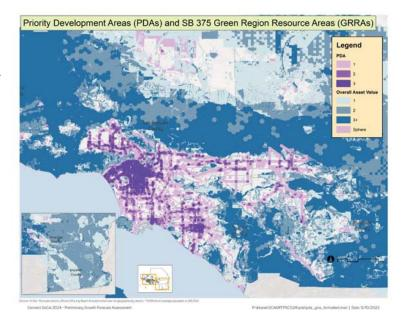


Preliminary Small Area Household Forecast Methodology

- 1. Estimate remaining general plan capacity and control to county/regional projection
- 2. Add RHNA/housing element rezone sites if needed
- 3. Growth prioritization steps
 - Increase in Priority Development Areas (PDAs)
 - Minimize in Green Region Resource Areas (GRRAs)

Number of Priority Development Areas																				0
Number of Green Region Resource Areas																*	3+	3+	3+	3+
Step #	1	2	3	4	5	6	7	8	9	10	11	12	13	14	15	16	17	18	19	20

Connect SoCal 2020's preliminary forecast only used Step 1.



17



THANK YOU!

For more information, please visit:

https://hub.scag.ca.gov/pages/ldx